RECREATION ACTIVATION AND ANIMATION

The Grand Canal

Portobello to Kylemore Road SUPPORTING DOCUMENT TO THE LINK, NODE AND ZONE INFORMATION

















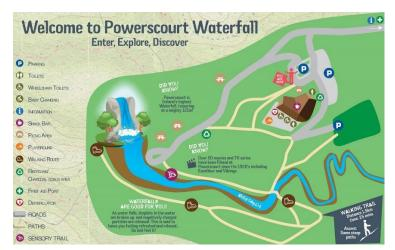




Infrastructure Links, Nodes and Zones Examples

The following are a series of passive and active recreation infrastructure examples that are appropriate for the Links, Nodes and Zones approach identified in the Recreation Plan. These examples incorporate functional attributes, support a distinctive brand for a site, have the potential to illustrate local heritage and placemaking, incorporate/stimulate art and creativity, support self-directed or peer led activities. This concept board identifies potential developments some of which may be suitable for the Grand Canal. They also illustrate the possible attitude, creativity and brand for the canal corridor.

Links: Way Finding Elements



Area outline and location map, Powerscourt



Area outline and location map, Famine Trail, Royal Canal



Embedded street map (Coventry)

Links: Way Finding Elements



Mile Markers



Trailhead Signage, Rochester USA

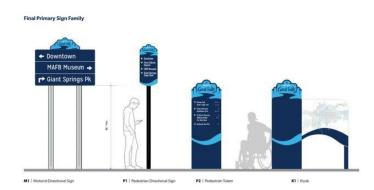


Direction signage, M80 Michigan, USA



Moto rest stop branding, UK

Links: Way Finding Elements



Sign branding, Great Falls City, Montana, USA



Street FurnitureMile marker, direction signage
SUSTRANS



Mile marker SUSTRANS direction signage



Heritage/Art work Portrait Benches Speen Valley Greenway



Bench/Public Art Kavanagh (Grand Canal)



Passive Recreation Spaces Plonk netting



Passive Recreation Spaces Plonk netting structured within a boardwalk jetty



Passive Recreation Spaces Steel container dining room for hire. Also possible as a recreation space, activity provider

space or community classroom resource



Passive Recreation Spaces Portable theatre





Passive Recreation Spaces
Plonk Place with large public blackboard



Passive Recreation Spaces Amphitheatre large



Passive Recreation Spaces Amphitheatre small



Public ArtPark wooden tie on feature



Public Art Wall/bird art



Public Art Sculpture Lock Keeper (Coventry)



Public Art Local Hero in laser cut corton steel (SUSTRANS)



Public Art Local Hero in laser cut corton steel (SUSTRANS)



Public Art Street Art (SUSTRANS)



Street Art Exhibition Process



Public Art Art in the community event



Oxford Bridge Canal, "Combat Graffiti" murals



Street Furniture Fencing



Street FurnitureImproving the aesthetic and reducing the threat of in-situ palisade fencing



Public Art Embedded wall ceramic. (Coventry)



Street Furniture/Public Art Trail Anchor Points



Street Furniture/Public ArtTrail Anchor Points, Chicane
and Access Control



Street Furniture/Public ArtTrail Anchor Points, Chicane
and Access Control



Street FurnitureDirection and Location
Signage



Street Furniture Local branded gate. Suir Blueway Clonmel, Corton steel



Land TrailRecreation Space
Infrastructure
Cycle Skills Feature



Trail surface signage

Nodes: Active Recreation, Structured Water activities



Canoe Slalom Infrastructure



Canoe Slalom Infrastructure moving water course



Canoe Slalom Infrastructure moving water course

Nodes: Active Recreation, Structured Water activities



Canoe Polo Infrastructure



Canoe Polo Infrastructure Floating goals



Inflatable Rafts and Stand Up Paddle Boards



Cardboard boat race

Nodes: Active Recreation, Structured Water activities



Dragon Boat Racing



Dragon Boat Training, Clonmel. Each boat is 16pprox.. 12.5 meters long. The canal at Suir bridge, Emmet bridge and Portobello harbour are all more than 17 meters width

Nodes: Active Recreation, Water Access



Low grass bank access



Low jetty kayak access

Nodes: Active Recreation, Water Access



Stepped jetty



Temporary floating pontoon, Royal Canal Cabra Canoe Club



Concrete canoe steps and slipway, river Suir Clonmel

Nodes: Active Recreation and Linear Active Play



Recreation Space Infrastructure

Portable bmx/scooter/skateboard site

Nodes: Active Recreation Linear Active Play



Recreation Space Infrastructure Energising existing wall area as a recreation space



Recreation Space Infrastructure
Portable activity



Recreation Space Infrastructure Portable bowling, mini golf etc.

Nodes: Active Recreation Linear Active Play



Outdoor Gym Newbridge, Co Kildare



Outdoor Gym Training Structure, River Nore Co Kilkenny



Active Recreation Zones Challenge wall, (River Seine)



Active Recreation Zones Challenge wall, (River Seine)

Nodes: Active Recreation and Linear Active Play




Traversing Wall, streetscape



Urban Park Traversing Wall, UK




Richmond Railway Bridge Melbourne



Richmond Railway Bridge Melbourne

Nodes: Active Recreation, Watercraft Storage



Steel container storage



Typical small watercraft racking

Zones: Environment and Heritage



Interpretation panels



Interpretation panels



Online resources



Bank edge rewilding biodiversity

Zones: Environment and Heritage



Canal clean-ups. Grand canal



DEVELOPED BY Humphrey Murphy Irish Leisure Consultants humphrey@ilc.ie www.ilc.ie