



Neighbourhood Renewal Area Profile Report

2021



Inner East Belfast Neighbourhood Renewal Area

Introduction

The aim of the People and Place Strategy is to help close the gap in the quality of life between the most deprived and the rest of society. In pursuing that aim it is important to understand what the key issues are and what needs to be addressed if we are to tackle the complex and multi-dimensional nature of deprivation.

Without knowing the full nature of the problem we were facing it is difficult to see how we can make reasoned decisions regarding the strategic priorities across patterns of deprivation within this area and monitor and evaluate those actions to effect change.

Whilst there have been a number of improvements over recent years, it is essential that we continue to develop the evidence base to better inform our decision making. To do that we need to rely on high quality information, derived from a variety of sources - expert knowledge; stakeholder consultation and existing statistics.

By using small areas geographies that best fit the current targeted areas we have been able to significantly improve the sources of data available to us. This enhanced evidence base provides us with robust and reliable statistics which will allow us to better understand and identify the key issues faced in this area.

This Area Profile report provides statistical data which underpins the 2017 multiple deprivation measures for this area. It provides a statistical evidence baseline for this area in terms of the seven domains of deprivation.

Further project specific data are included as links in Appendix 1.

User Notes

i. The information is broadly split into three parts:

Multiple Deprivation Ranking for each Domain (MDM 2017)

Gap Analysis Table and Summary

Measuring of impact across each Key Outcome Indicator.

As the Neighbourhood Renewal Areas are defined by the Multiple Deprivation, MDM rankings are included at the beginning of each section (where available)

The Gap Analysis table and Summary provide a high level data across the key indicators on whether the Neighbourhood Renewal Area (NRA) has experienced a positive or negative outcome or if there has been relatively little change. The table allows the user to compare the NRA and Non NRAs baseline position and the most current year available. The colour blocking shows whether the indicator has improved (green), not changed (yellow) or deteriorated (red) when the most recent year available is compared with the baseline position. The final column in the table shows whether the gap between the NRA and Non NRAs has widened (red arrow), is unchanged (yellow arrow) or had narrowed (green arrow).

The summary infographics of the key background data are provided for each of these.

The measuring of the individual key outcome indicators provides data on a year by year basis across a given period. This information allows the user to examine the trend and variances and consider if there has been any outside influence, for example, the economic downturn.

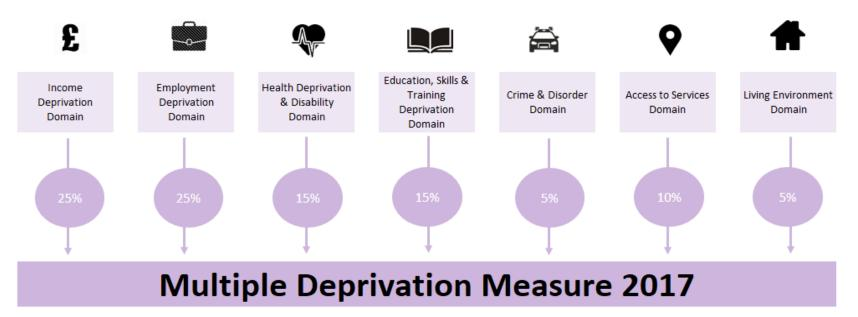
ii. Care should be taken when interpreting a positive or negative outcome as the NRA may still be experiencing significant problems – improving but still significantly behind Non NRAs.

iii. Universal Credit (UC), which replaced Jobseeksers Allowance, Income Support, Working Tax Credit, Child Tax Credit and Housing Benefit, began in September 2017 through a phased geographical roll-out. This may be one of the reasons behind the decrease in claimants across the following: Job Seekers Allowance Income Support Pension Credit

iv. Caution is advised when interpreting change over time where numbers are small. This is particularly evident when examining our smaller NRAs. The Demography section of this report provides information relating to the population size and breakdown.

v. Key Stage assessment data has been impacted by industrial action over the past few years resulting in incomplete returns to the Department. Weighting exercises were conducted on the available data to calculate 'best estimates' at a Northern Ireland level but it is not possible to use the available data to provide information at lower geographical levels or for individual schools. Data for 'No GCSEs' is not available for more recent years due to the small number in Northern Ireland, meaning that analysis by area would not be appropriate.

Seven Domains of Deprivation



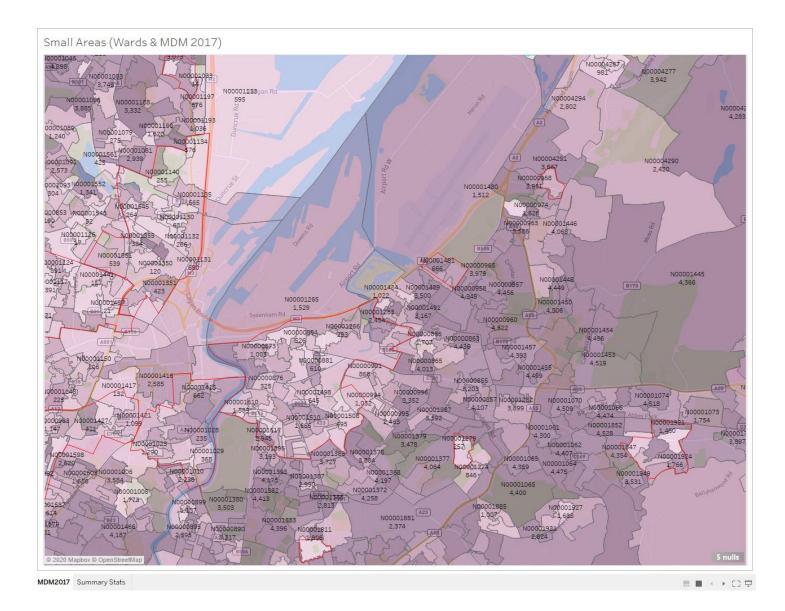
The following table details each of the small areas which broadly form the Inner East Belfast NRA. There are 4,537 small areas across NI with 1 being the most deprived and 4,537 being the least.

SA	Multiple Deprivation Measure Rank	Income Domain Rank	Employment Domain Rank (18-64 years)	Health Deprivation and Disability Domain Rank	Education, Skills and Training Domain Rank	Access to Services Domain Rank	Living Environment Domain Rank	Crime and Disorder Domain Rank	Population
N00000882 (Ballymacarrett ward)	35	130	138	318	21	3,319	890	36	287
N00001812 (Cregagh ward)	91	316	116	231	84	4,327	1,991	204	332
N00000878 (Ballymacarrett ward)	154	1,935	196	31	12	4,374	3,883	35	259
N00001503 (The Mount ward)	157	1,066	281	170	14	3,397	1,411	33	238
N00001267 (Island ward)	162	346	499	181	11	3,579	4,202	453	381
N00001506 (The Mount ward)	183	122	925	875	39	4,336	163	515	242
N00000883 (Ballymacarrett ward)	245	833	372	250	50	3,687	1,129	899	253
N00001279 (Knock ward)	257	304	153	604	1,075	1,786	1,491	1,090	157
N00001511 (The Mount ward)	291	969	637	442	20	3,621	276	424	651
N00001266 (Island ward)	293	2,273	208	72	105	3,290	4,416	497	251
N00000875 (Ballymacarrett ward)	295	652	489	195	194	3,792	2,231	286	252
N00000877 (Ballymacarrett ward)	324	238	846	439	129	3,502	4,308	1,129	398
N00000876 (Ballymacarrett ward)	325	1,319	139	226	469	3,917	1,706	479	195
N00001616 (Woodstock ward)	332	322	629	651	438	4,502	245	222	295
N00001501 (The Mount ward)	369	1,180	521	459	79	3,456	1,723	129	507
N00001504 (The Mount ward)	382	3,062	405	378	38	3,565	504	60	304
N00001268 (Island ward)	471	938	487	512	134	3,140	4,034	1,222	294
N00001508 (The Mount ward)	495	457	1,007	397	550	3,709	856	343	576
N00001621 (Woodstock ward)	505	371	1,148	692	513	4,347	121	577	229
N00000884 (Ballymacarrett ward)	526	835	321	222	1,294	4,025	4,495	461	198
N00001614 (Woodstock ward)	528	858	993	400	307	4,257	321	344	221
N00001619 (Woodstock ward)	537	641	798	731	600	4,472	97	368	271
N00001513 (The Mount ward)	560	889	857	740	561	4,434	90	89	267
N00000885 (Ballymacarrett ward)	566	506	975	631	429	3,675	1,065	685	688
N00001280 (Knock ward)	577	862	581	643	539	2,138	804	1,869	223

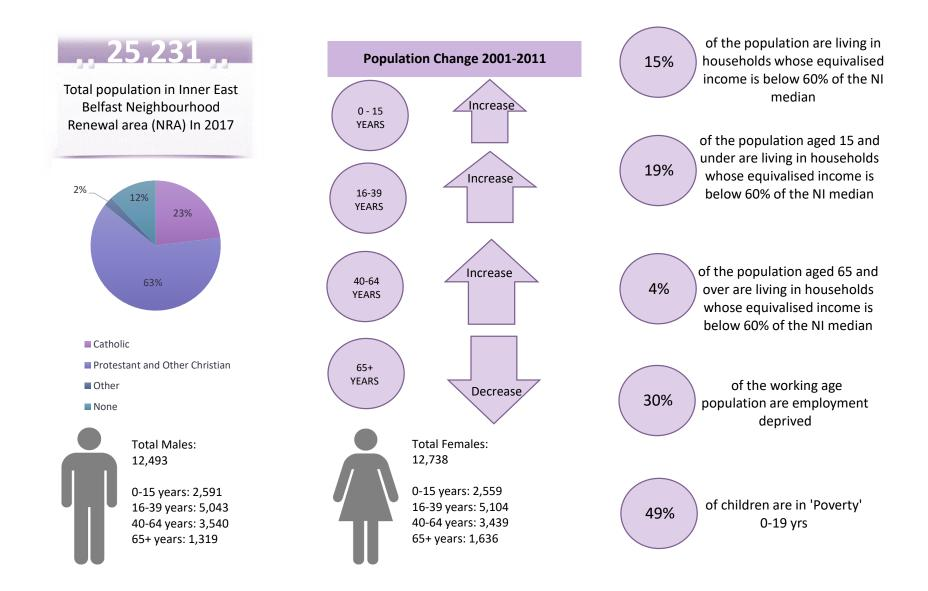
SA	Multiple Deprivation Measure Rank	Income Domain Rank	Employment Domain Rank (18-64 years)	Health Deprivation and Disability Domain Rank	Education, Skills and Training Domain Rank	Access to Services Domain Rank	Living Environment Domain Rank	Crime and Disorder Domain Rank	Population
N00001620 (Woodstock ward)	586	1,418	907	637	119	4,468	339	484	433
N00001612 (Woodstock ward)	604	1,626	590	394	136	4,390	3,417	812	336
N00000881 (Ballymacarrett ward)	610	3,424	312	208	372	3,831	1,766	418	365
N00001500 (The Mount ward)	636	1,478	440	627	820	4,510	596	86	230
N00001611 (Woodstock ward)	643	844	604	366	631	4,411	3,925	710	340
N00001498 (The Mount ward)	645	757	1,172	543	296	3,296	1,175	832	426
N00001481 (Sydenham ward)	666	4,194	397	448	144	2,537	3,427	209	256
N00001607 (Woodstock ward)	669	719	1,382	823	455	3,453	2	1,492	277
N00000879 (Ballymacarrett ward)	672	2,249	476	315	341	4,462	1,111	776	1014
N00001507 (The Mount ward)	683	2,846	640	537	125	4,422	366	560	297
N00001264 (Island ward)	732	2,712	996	737	42	2,898	544	901	210
N00001604 (Woodstock ward)	761	580	1,263	866	929	4,307	289	346	294
N00001499 (The Mount ward)	774	1,133	1,331	1,101	123	4,531	481	744	378
N00000880 (Ballymacarrett ward)	788	2,682	659	612	410	3,493	921	62	319
N00001618 (Woodstock ward)	798	1,869	1,170	880	94	4,039	447	821	252
N00001608 (Woodstock ward)	997	1,814	1,760	1,120	152	3,855	270	624	256
N00001605 (Woodstock ward)	999	3,106	1,271	1,067	205	4,356	79	212	287
N00000873 (Ballymacarrett ward)	1,003	2,295	994	419	402	3,854	1,485	1,046	321
N00001615 (Woodstock ward)	1,005	1,634	1,193	817	432	4,460	867	347	327
N00000994 (Bloomfield ward)	1,032	1,228	1,415	1,090	501	3,360	1,333	257	945
N00001502 (The Mount ward)	1,072	3,496	1,457	854	159	3,544	657	115	470
N00001509 (The Mount ward)	1,107	2,015	1,104	483	687	3,775	2,125	482	446
N00001505 (The Mount ward)	1,126	1,657	1,959	1,077	207	3,774	1,161	432	540
N00001512 (The Mount ward)	1,143	2,630	1,642	1,398	126	4,498	286	458	340
N00001613 (Woodstock ward)	1,173	2,343	1,518	726	357	4,529	708	407	741
N00001609 (Woodstock ward)	1,221	993	2,027	1,454	987	3,637	92	787	295
N00001273 (Island ward)	1,366	2,194	823	899	1,244	4,504	808	1,408	274
N00001610 (Woodstock ward)	1,383	1,239	1,040	628	2,686	4,112	4,259	584	227

SA	Multiple Deprivation Measure Rank	Income Domain Rank	Employment Domain Rank (18-64 years)	Health Deprivation and Disability Domain Rank	Education, Skills and Training Domain Rank	Access to Services Domain Rank	Living Environment Domain Rank	Crime and Disorder Domain Rank	Population
N00001622 (Woodstock ward)	1,386	1,397	1,722	1,828	1,286	4,229	14	735	202
N00000874 (Ballymacarrett ward)	1,393	3,837	927	633	925	2,538	3,069	326	513
N00001480 (Sydenham ward)	1,512	2,944	764	941	1,007	1,905	3,835	4,211	524
N00001265 (Island ward)	1,529	2,690	1,893	935	527	1,632	2,220	1,379	1145
N00001510 (The Mount ward)	1,665	1,532	1,842	1,431	1,402	4,480	522	815	226
N00001606 (Woodstock ward)	1,911	1,516	2,224	1,673	1,744	4,192	249	1,596	215
N00001271 (Island ward)	1,931	1,779	2,283	1,506	1,356	3,484	1,119	763	1601
N00001270 (Island ward)	1,984	3,524	1,243	1,100	1,549	4,404	513	1,738	259
N00000970 (Belmont ward)	2,203	2,197	2,135	1,275	1,262	2,631	4,210	2,405	456
N00001269 (Island ward)	2,231	1,671	3,048	2,240	1,104	4,525	541	1,250	510
N00001263 (Island ward)	2,454	3,602	1,657	1,809	1,904	3,108	1,327	911	315
N00001617 (Woodstock ward)	2,945	4,084	3,591	3,022	1,371	4,351	29	991	250
N00001272 (Island ward)	2,972	2,605	2,396	2,813	2,839	4,456	589	1,471	185

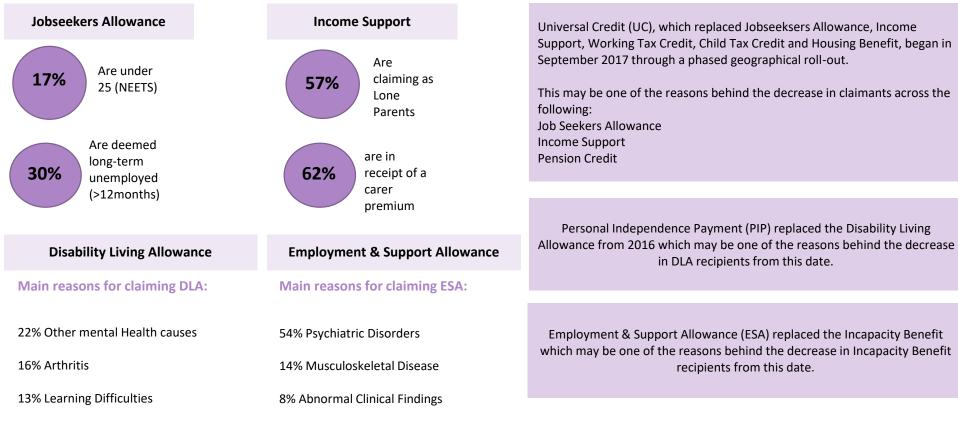
Key:	0-10%	1
	11-20%	2
	21-30%	3
	31-40%	4
	41-50%	5
	51-60%	6
	61-70%	7
	71-80%	8
	81-90%	9
	91-100%	10

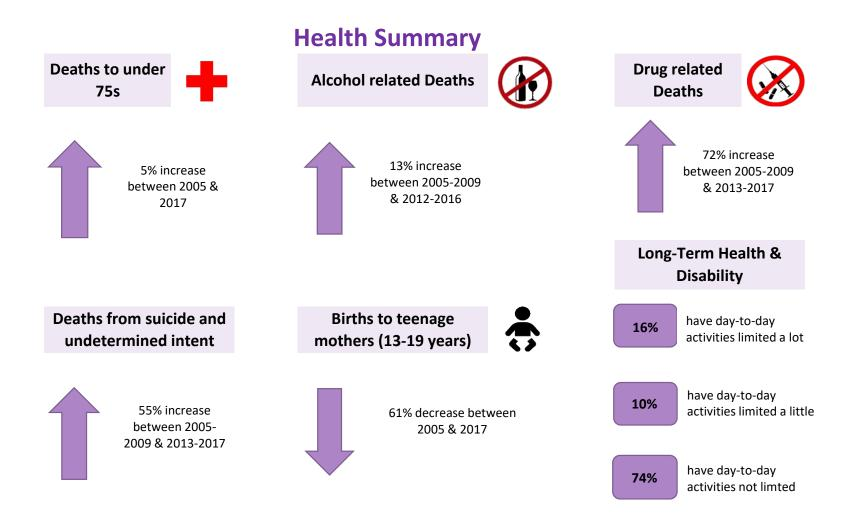


Inner East Belfast Neighbourhood Renewal Area




Economic Renewal Summary





Proportion of pupils attending Special 13% Schools or attending primary school with Special Education Needs Stages 3-5 Proportion of pupils attending Special Schools or who are attending post-primary 14 schools with Special Education Needs Stages 3-5



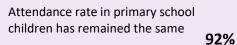
74% decrease in those achieving no GCSE's

Inner East Belfast Neighbourhood Renewal Area - Area Profile Report

Page 12 of 90

48% increase in School leavers going

Education Summary



Attendance rate in Post - primary school children has increased 89% (% of half days attended)

Average primary school class size has increased from 2006-2018

Attainment

54% increase in those achieving at least 5 GCSE's grades A*-C (or equiv)

51% increase in those achieving at least 5

further education



71% decrease in School leavers into Training



Income Domain

The following table highlights how each small area within Inner East Belfast has ranked under the Income domain. The colour key indicates which areas are in which decile for deprivation.

SA	Income
N00001506 (The Mount ward)	122
N00000882 (Ballymacarrett ward)	130
N00000877 (Ballymacarrett ward)	238
N00001279 (Knock ward)	304
N00001812 (Cregagh ward)	316
N00001616 (Woodstock ward)	322
N00001267 (Island ward)	346
N00001621 (Woodstock ward)	371
N00001508 (The Mount ward)	457
N00000885 (Ballymacarrett ward)	506
N00001604 (Woodstock ward)	580
N00001619 (Woodstock ward)	641
N00000875 (Ballymacarrett ward)	652
N00001607 (Woodstock ward)	719
N00001498 (The Mount ward)	757
N00000883 (Ballymacarrett ward)	833
N00000884 (Ballymacarrett ward)	835
N00001611 (Woodstock ward)	844
N00001614 (Woodstock ward)	858
N00001280 (Knock ward)	862
N00001513 (The Mount ward)	889
N00001268 (Island ward)	938
N00001511 (The Mount ward)	969
N00001609 (Woodstock ward)	993
N00001503 (The Mount ward)	1,066
N00001499 (The Mount ward)	1,133
N00001501 (The Mount ward)	1,180

Key:	0-10%	1
	11-20%	2
	21-30%	3
	31-40%	4
	41-50%	5
	51-60%	6
	61-70%	7
	71-80%	8
	81-90%	9
	91-100%	10

SA	Income
N00000994 (Bloomfield ward)	1,228
N00001610 (Woodstock ward)	1,239
N00000876 (Ballymacarrett ward)	1,319
N00001622 (Woodstock ward)	1,397
N00001620 (Woodstock ward)	1,418
N00001500 (The Mount ward)	1,478
N00001606 (Woodstock ward)	1,516
N00001510 (The Mount ward)	1,532
N00001612 (Woodstock ward)	1,626
N00001615 (Woodstock ward)	1,634
N00001505 (The Mount ward)	1,657
N00001269 (Island ward)	1,671
N00001271 (Island ward)	1,779
N00001608 (Woodstock ward)	1,814
N00001618 (Woodstock ward)	1,869
N00000878 (Ballymacarrett ward)	1,935
N00001509 (The Mount ward)	2,015
N00001273 (Island ward)	2,194
N00000970 (Belmont ward)	2,197
N00000879 (Ballymacarrett ward)	2,249
N00001266 (Island ward)	2,273
N00000873 (Ballymacarrett ward)	2,295
N00001613 (Woodstock ward)	2,343
N00001272 (Island ward)	2,605
N00001512 (The Mount ward)	2,630
N00000880 (Ballymacarrett ward)	2,682
N00001265 (Island ward)	2,690
N00001264 (Island ward)	2,712
N00001507 (The Mount ward)	2,846
N00001480 (Sydenham ward)	2,944
N00001504 (The Mount ward)	3,062
N00001605 (Woodstock ward)	3,106

SA	Income
N00000881 (Ballymacarrett ward)	3,424
N00001502 (The Mount ward)	3,496
N00001270 (Island ward)	3,524
N00001263 (Island ward)	3,602
N00000874 (Ballymacarrett ward)	3,837
N00001617 (Woodstock ward)	4,084
N00001481 (Sydenham ward)	4,194

Within the MDM2017, the Income domain has a single indicator:			
	NI	Inner East	
	Average	Belfast	
Income Indicators The proportion of the population living in households whose equivalised income is below 60 per cent of the NI median	13%	15%	

Jobseekers Allowance

Jobseekers allowance claimants	2005	2006	2007	2008	2009	2010	2011	2012	2013	2014	2015	2016	2017	2018	2019
Inner East Belfast NRA	3.6	3.9	3.7	2.8	4.1	6.4	8.0	8.5	9.0	8.5	6.8	5.5	5.0	6.8	3.8
Non Neighbourhood Renewal Area	2.0	1.9	1.7	1.6	3.0	4.0	4.1	4.2	4.5	3.9	3.0	2.6	2.1	1.9	1.1
Belfast LGD						6.0	6.4	6.7	7.3	6.4	5.2	4.2	3.6	3.1	1.8

(% of working age population, * 2020 figures for the NRA and non-NRA calculated using the population for 2019)

Of those claiming Jobseekers Allowance in 2018 in Inner East Belfast NRA:

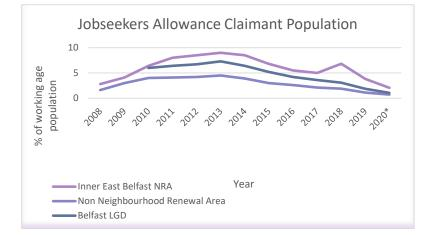
17% are under 25 (NEETS)

30% are deemed long-term unemployed (12 months and over)

Comparable figures for Non Neighbourhood Renewal Areas are:

21% are under 25 (NEETS)

33% are deemed long-term unemployed (12 months and over)



Income support

Income support claimants	2003	2004	2005	2006	2007	2008	2009	2010	2011	2012	2013	2014	2015	2016	2017	2018
Inner East Belfast NRA	34.2	20.9	20.6	20.7	19.2	18.3	16.9	15.4	14.4	13.0	10.1	7.3	6.0	6.0	5.7	9.1
Non Neighbourhood Renewal Area	12.5	6.4	6.3	6.2	6.0	5.8	5.8	5.4	5.1	4.8	3.9	3.0	2.4	2.4	2.3	2.1
Belfast LGD								12.3	11.6	10.6	8.5	6.1	5.2	5.1	5.1	4.6

(% of working age population, * 2020 figures for the NRA and non-NRA calculated using population for 2019)

Of those claiming Income support in 2018 in Inner East Belfast NRA:

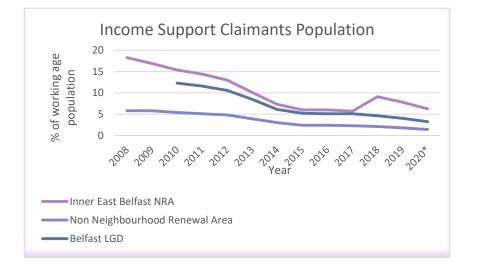
57% are claiming as Lone Parents.

62% are in receipt of Carer Premium.

Comparable figures for Non Neighbourhood Renewal Areas are:

49% are claiming as Lone Parents.

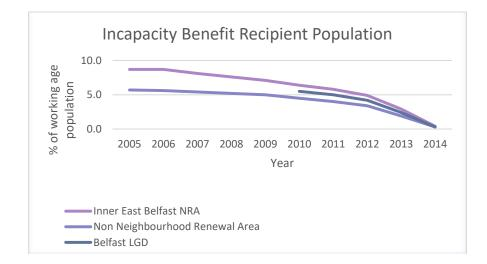
66% are in receipt of Carer Premium.



Incapacity Benefit

Incapacity Benefit Recipients	2005	2006	2007	2008	2009	2010	2011	2012	2013	2014
Inner East Belfast NRA	8.7	8.7	8.1	7.6	7.1	6.4	5.8	4.9	2.9	0.4
Non Neighbourhood Renewal Area	5.7	5.6	5.4	5.2	5.0	4.5	4.0	3.4	1.9	0.3
Belfast LGD						5.5	5	4.2	2.4	0.3

(% of working age population)

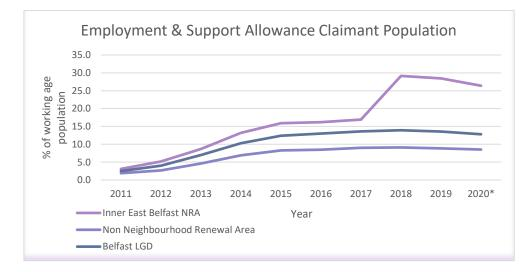


Employment support allowance

Employment and Support Allowance Claimants	2011	2012	2013	2014	2015	2016	2017	2018	2019	2020*
Inner East Belfast NRA	3.1	5.2	8.7	13.2	15.9	16.2	16.9	29.1	28.5	26.4
Non Neighbourhood Renewal Area	1.9	2.7	4.6	6.9	8.3	8.5	9.0	9.1	8.9	8.5
Belfast LGD	2.5	4.0	7.0	10.3	12.4	13.0	13.6	13.9	13.6	12.8

(% of working age population, * 2020 figures for the NRA and non-NRA calculated using population for 2019)

The main reasons for claiming Employment and Support All	owance
in 2018 for Inner East Belfast NRA are:	
Psychiatric Disorders	54%
Musculoskeletal Disease	14%
Abnormal Clinical Findings	8%

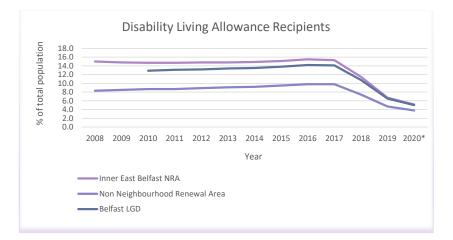


Disability Living Allowance

Disability Living Allowance Recipients	2003	2004	2005	2006	2007	2008	2009	2010	2011	2012	2013	2014	2015	2016	2017	2018	2019	2020*
Inner East Belfast NRA	14.7	15.2	15.2	15.6	15.3	15.0	14.8	14.7	14.7	14.8	14.8	14.9	15.1	15.5	15.3	11.5	6.7	5.2
Non Neighbourhood Renewal Area	7.3	7.7	8.0	8.2	8.3	8.3	8.5	8.7	8.7	8.9	9.1	9.2	9.5	9.8	9.8	7.4	4.7	3.8
Belfast LGD								12.9	13.1	13.2	13.4	13.5	13.8	14.2	14.1	10.8	6.5	5.0

(% of total population, * 2020 figures for the NRA and non-NRA calculated using population for 2019)

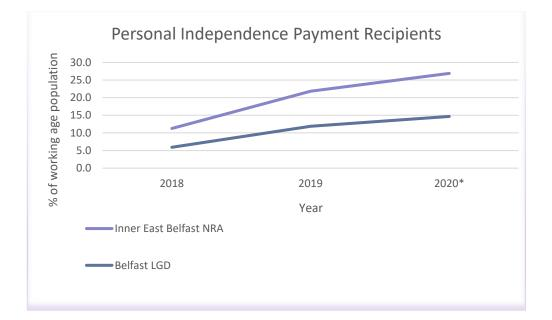
The main reasons for claiming Disability Living	
Allowance in 2018 for Inner East Belfast NRA are:	
Other mental health causes	22%
Arthritis	17%
Learning difficulties	8%



Personal Independence Payments

Personal Independence Payment Recipients	2018	2019	2020*
Inner East Belfast NRA	11.3	21.8	26.9
Belfast LGD	5.9	11.9	14.7

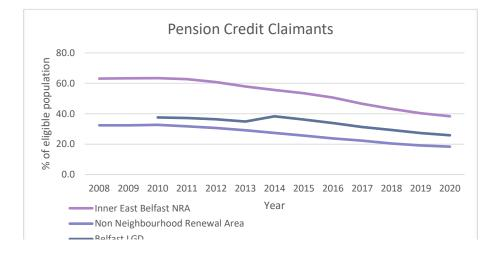
(% of working age population, * 2020 figures for the NRA calculated using population for 2019)



Pension credit

Pension Credit Claimants	2005	2006	2007	2008	2009	2010	2011	2012	2013	2014	2015	2016	2017
Inner East Belfast NRA	59.1	60.2	61.7	63.1	63.3	63.4	62.7	60.8	57.9	55.6	53.5	50.6	46.5
Non Neighbourhood Renewal Area	33.8	33.9	33.3	32.4	32.4	32.7	31.7	30.6	29.1	27.4	25.6	23.8	22.3
Belfast LGD						37.6	37.2	36.4	34.9	38.3	36.2	33.9	31.3

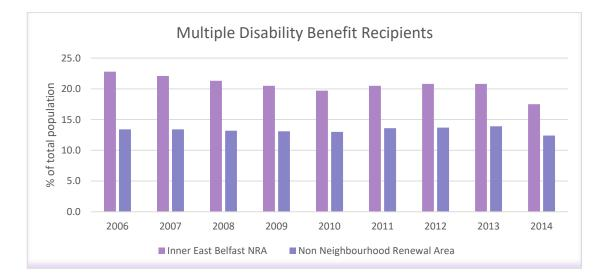
(% of eligible population, * 2020 figures for the NRA and non-NRA calculated using population for 2019)



Multiple Disability Benefits

Multiple Disability Benefit Recipients	2006	2007	2008	2009	2010	2011	2012	2013	2014
Inner East Belfast NRA	22.8	22.1	21.3	20.5	19.7	20.5	20.8	20.8	17.5
Non Neighbourhood Renewal Area	13.4	13.4	13.2	13.1	13.0	13.6	13.7	13.9	12.4
Belfast LGD									

(% of total population)



Health Domain

The following table highlights how each small area within Inner East Belfast has ranked under the Health domain. The colour key indicates which areas are in which decile for deprivation.

N00000878 (Ballymacarrett ward) 33 N00001266 (Island ward) 17 N00001503 (The Mount ward) 17 N00001267 (Island ward) 18 N00000875 (Ballymacarrett ward) 20 N00000881 (Ballymacarrett ward) 20 N00000884 (Ballymacarrett ward) 22 N00000884 (Ballymacarrett ward) 22 N000008876 (Ballymacarrett ward) 22 N00001812 (Cregagh ward) 23 N00000883 (Ballymacarrett ward) 34 N00000882 (Ballymacarrett ward) 34 N00001611 (Woodstock ward) 36 N00001504 (The Mount ward) 37 N00001508 (The Mount ward) 39 N00001508 (The Mount ward) 39 N00001508 (The Mount ward) 44 N00001501 (The Mount ward) 44 N00001501 (The Mount ward) 44 N00001509 (The Mount ward) 44 N00001509 (The Mount ward) 45 N00001509 (The Mount ward) 45 N00001509 (The Mount ward) 45 N00001509 (The Mount ward) 54 <t< th=""><th>SA</th><th>Health</th></t<>	SA	Health
N00001503 (The Mount ward) 17 N00001267 (Island ward) 18 N00000875 (Ballymacarrett ward) 19 N00000881 (Ballymacarrett ward) 20 N00000884 (Ballymacarrett ward) 22 N00000876 (Ballymacarrett ward) 22 N00000876 (Ballymacarrett ward) 22 N00001812 (Cregagh ward) 23 N00000883 (Ballymacarrett ward) 24 N00000883 (Ballymacarrett ward) 34 N00000882 (Ballymacarrett ward) 34 N00001611 (Woodstock ward) 36 N00001504 (The Mount ward) 37 N00001508 (The Mount ward) 39 N00001508 (The Mount ward) 40 N00001511 (The Mount ward) 44 N00001501 (The Mount ward) 44 N00001501 (The Mount ward) 44 N00001501 (The Mount ward) 44 N00001509 (The Mount ward) 44 N00001509 (The Mount ward) 45 N00001507 (The Mount ward) 45 N00001507 (The Mount ward) 54 N00001498 (The Mount ward) 54	N00000878 (Ballymacarrett ward)	3
N00001267 (Island ward) 18 N00000875 (Ballymacarrett ward) 19 N00000881 (Ballymacarrett ward) 20 N00000884 (Ballymacarrett ward) 22 N00000884 (Ballymacarrett ward) 22 N00000876 (Ballymacarrett ward) 22 N00001812 (Cregagh ward) 23 N00000883 (Ballymacarrett ward) 24 N00000883 (Ballymacarrett ward) 24 N00000882 (Ballymacarrett ward) 34 N00001611 (Woodstock ward) 36 N00001612 (Woodstock ward) 36 N00001612 (Woodstock ward) 36 N00001508 (The Mount ward) 36 N00001508 (The Mount ward) 36 N00001511 (The Mount ward) 44 N00001501 (The Mount ward) 44 N00001501 (The Mount ward) 44 N00001501 (The Mount ward) 44 N00001507 (The Mount ward) 44 N00001507 (The Mount ward) 45 N00001507 (The Mount ward) 54 N00001498 (The Mount ward) 54	N00001266 (Island ward)	7
N00000875 (Ballymacarrett ward) 19 N00000881 (Ballymacarrett ward) 20 N00000884 (Ballymacarrett ward) 22 N00000876 (Ballymacarrett ward) 22 N00001812 (Cregagh ward) 23 N00000883 (Ballymacarrett ward) 23 N00000883 (Ballymacarrett ward) 24 N00000883 (Ballymacarrett ward) 34 N00000882 (Ballymacarrett ward) 34 N00001611 (Woodstock ward) 36 N00001504 (The Mount ward) 36 N00001612 (Woodstock ward) 36 N00001508 (The Mount ward) 36 N00001508 (The Mount ward) 36 N00001508 (The Mount ward) 46 N00001511 (The Mount ward) 47 N00001501 (The Mount ward) 44 N00001501 (The Mount ward) 44 N00001501 (The Mount ward) 44 N00001507 (The Mount ward) 46 N00001507 (The Mount ward) 54 N00001498 (The Mount ward) 54	N00001503 (The Mount ward)	17
N00000881 (Ballymacarrett ward) 20 N00000884 (Ballymacarrett ward) 22 N00000876 (Ballymacarrett ward) 22 N00001812 (Cregagh ward) 23 N00000883 (Ballymacarrett ward) 24 N00000883 (Ballymacarrett ward) 24 N00000883 (Ballymacarrett ward) 34 N00000882 (Ballymacarrett ward) 34 N00001611 (Woodstock ward) 36 N00001504 (The Mount ward) 37 N00001508 (The Mount ward) 39 N00001508 (The Mount ward) 39 N00001508 (The Mount ward) 44 N00001511 (The Mount ward) 44 N00001501 (The Mount ward) 44 N00001507 (The Mount ward) 45 N00001507 (The Mount ward) 54 N00001498 (The Mount ward) 54	N00001267 (Island ward)	18
N00000884 (Ballymacarrett ward) 22 N00000876 (Ballymacarrett ward) 22 N00001812 (Cregagh ward) 23 N00000883 (Ballymacarrett ward) 23 N00000883 (Ballymacarrett ward) 34 N00000882 (Ballymacarrett ward) 34 N00001611 (Woodstock ward) 36 N00001504 (The Mount ward) 37 N00001508 (The Mount ward) 39 N00001508 (The Mount ward) 39 N00001508 (The Mount ward) 39 N00001511 (Woodstock ward) 40 N00001508 (The Mount ward) 40 N00001511 (The Mount ward) 44 N00001501 (The Mount ward) 44 N00001501 (The Mount ward) 44 N00001509 (The Mount ward) 44 N00001509 (The Mount ward) 44 N00001509 (The Mount ward) 45 N00001507 (The Mount ward) 54 N00001498 (The Mount ward) 54	N00000875 (Ballymacarrett ward)	19
N00000876 (Ballymacarrett ward) 22 N00001812 (Cregagh ward) 23 N00000883 (Ballymacarrett ward) 26 N00000879 (Ballymacarrett ward) 31 N00000882 (Ballymacarrett ward) 31 N00001611 (Woodstock ward) 36 N00001504 (The Mount ward) 37 N00001612 (Woodstock ward) 39 N00001614 (Woodstock ward) 39 N00001614 (Woodstock ward) 39 N00001508 (The Mount ward) 39 N00001510 (The Mount ward) 40 N00001511 (The Mount ward) 41 N00001511 (The Mount ward) 44 N00001501 (The Mount ward) 44 N00001509 (The Mount ward) 44 N00001507 (The Mount ward) 44 N00001507 (The Mount ward) 54 N00001507 (The Mount ward) 54 N00001498 (The Mount ward) 54	N00000881 (Ballymacarrett ward)	20
N00001812 (Cregagh ward) 23 N00000883 (Ballymacarrett ward) 25 N00000879 (Ballymacarrett ward) 34 N00000882 (Ballymacarrett ward) 34 N00001611 (Woodstock ward) 36 N00001504 (The Mount ward) 37 N00001504 (The Mount ward) 37 N00001508 (The Mount ward) 39 N00001508 (The Mount ward) 39 N00001508 (The Mount ward) 40 N00001508 (The Mount ward) 41 N00001508 (The Mount ward) 42 N00001511 (The Mount ward) 44 N00001501 (The Mount ward) 44 N00001501 (The Mount ward) 44 N00001509 (The Mount ward) 44 N00001507 (The Mount ward) 45 N00001507 (The Mount ward) 54 N00001498 (Island ward) 54 N00001498 (The Mount ward) 54	N00000884 (Ballymacarrett ward)	22
N00000883 (Ballymacarrett ward) 26 N00000879 (Ballymacarrett ward) 31 N00000882 (Ballymacarrett ward) 31 N00001611 (Woodstock ward) 36 N00001611 (Woodstock ward) 37 N00001504 (The Mount ward) 37 N00001508 (The Mount ward) 39 N00001508 (The Mount ward) 39 N00001508 (The Mount ward) 40 N00001508 (The Mount ward) 40 N00001511 (The Mount ward) 41 N00001511 (The Mount ward) 44 N00001501 (The Mount ward) 44 N00001509 (The Mount ward) 44 N00001509 (The Mount ward) 45 N00001507 (The Mount ward) 51 N00001498 (Island ward) 51 N00001498 (The Mount ward) 54	N00000876 (Ballymacarrett ward)	22
N00000879 (Ballymacarrett ward) 31 N00000882 (Ballymacarrett ward) 31 N00001611 (Woodstock ward) 36 N00001504 (The Mount ward) 37 N00001612 (Woodstock ward) 39 N00001612 (Woodstock ward) 39 N00001508 (The Mount ward) 39 N00001614 (Woodstock ward) 39 N00001614 (Woodstock ward) 40 N00001614 (Woodstock ward) 40 N00001508 (The Mount ward) 41 N00001511 (The Mount ward) 43 N00001501 (The Mount ward) 44 N00001501 (The Mount ward) 44 N00001501 (The Mount ward) 44 N00001507 (The Mount ward) 54 N00001268 (Island ward) 54 N00001498 (The Mount ward) 54	N00001812 (Cregagh ward)	23
N00000882 (Ballymacarrett ward) 31 N00001611 (Woodstock ward) 36 N00001504 (The Mount ward) 37 N00001504 (The Mount ward) 39 N00001612 (Woodstock ward) 39 N00001508 (The Mount ward) 39 N00001614 (Woodstock ward) 40 N00001614 (Woodstock ward) 40 N00001614 (Woodstock ward) 41 N00001508 (The Mount ward) 41 N00001511 (The Mount ward) 44 N00001501 (The Mount ward) 44 N00001501 (The Mount ward) 44 N00001509 (The Mount ward) 45 N00001507 (The Mount ward) 51 N00001507 (The Mount ward) 51 N00001498 (The Mount ward) 54	N00000883 (Ballymacarrett ward)	25
N00001611 (Woodstock ward) 36 N00001504 (The Mount ward) 37 N00001504 (The Mount ward) 37 N00001508 (The Mount ward) 39 N00001508 (The Mount ward) 39 N00001614 (Woodstock ward) 40 N00001614 (Woodstock ward) 40 N00001614 (Woodstock ward) 40 N00001614 (Woodstock ward) 40 N00000873 (Ballymacarrett ward) 41 N00001511 (The Mount ward) 44 N00001501 (The Mount ward) 44 N00001509 (The Mount ward) 45 N00001509 (The Mount ward) 51 N00001268 (Island ward) 51 N00001498 (The Mount ward) 53 N00001498 (The Mount ward) 54	N00000879 (Ballymacarrett ward)	31
N00001504 (The Mount ward) 37 N00001612 (Woodstock ward) 39 N00001612 (Woodstock ward) 39 N00001508 (The Mount ward) 39 N00001614 (Woodstock ward) 40 N00001614 (Woodstock ward) 40 N00000873 (Ballymacarrett ward) 41 N00000877 (Ballymacarrett ward) 43 N00001511 (The Mount ward) 44 N00001501 (The Mount ward) 44 N00001509 (The Mount ward) 45 N00001509 (The Mount ward) 51 N00001268 (Island ward) 53 N00001498 (The Mount ward) 53 N00001498 (The Mount ward) 54	N00000882 (Ballymacarrett ward)	31
N00001612 (Woodstock ward) 39 N00001508 (The Mount ward) 39 N00001508 (The Mount ward) 39 N00001614 (Woodstock ward) 40 N00000873 (Ballymacarrett ward) 41 N00000877 (Ballymacarrett ward) 43 N00001511 (The Mount ward) 44 N00001501 (The Mount ward) 44 N00001501 (The Mount ward) 44 N00001509 (The Mount ward) 45 N00001507 (The Mount ward) 54 N00001498 (The Mount ward) 54	N00001611 (Woodstock ward)	36
N00001508 (The Mount ward) 39 N00001614 (Woodstock ward) 40 N00000873 (Ballymacarrett ward) 41 N00000877 (Ballymacarrett ward) 43 N00001511 (The Mount ward) 44 N00001511 (The Mount ward) 44 N00001501 (The Mount ward) 44 N00001509 (The Mount ward) 45 N00001509 (The Mount ward) 54 N00001268 (Island ward) 53 N00001498 (The Mount ward) 54	N00001504 (The Mount ward)	37
N00001614 (Woodstock ward) 40 N00000873 (Ballymacarrett ward) 41 N00000877 (Ballymacarrett ward) 43 N00001511 (The Mount ward) 44 N00001511 (The Mount ward) 44 N00001501 (The Mount ward) 44 N00001509 (The Mount ward) 45 N00001509 (The Mount ward) 51 N00001268 (Island ward) 53 N00001507 (The Mount ward) 53 N00001498 (The Mount ward) 54	N00001612 (Woodstock ward)	39
N00000873 (Ballymacarrett ward) 41 N00000877 (Ballymacarrett ward) 43 N00001511 (The Mount ward) 44 N00001481 (Sydenham ward) 44 N00001501 (The Mount ward) 44 N00001509 (The Mount ward) 45 N00001509 (The Mount ward) 51 N00001268 (Island ward) 53 N00001507 (The Mount ward) 53 N00001498 (The Mount ward) 54	N00001508 (The Mount ward)	39
N00000877 (Ballymacarrett ward) 43 N00001511 (The Mount ward) 44 N00001481 (Sydenham ward) 44 N00001501 (The Mount ward) 44 N00001509 (The Mount ward) 45 N00001268 (Island ward) 54 N00001507 (The Mount ward) 53 N00001498 (The Mount ward) 54	N00001614 (Woodstock ward)	40
N00001511 (The Mount ward) 44 N00001481 (Sydenham ward) 44 N00001501 (The Mount ward) 45 N00001509 (The Mount ward) 46 N00001268 (Island ward) 51 N00001507 (The Mount ward) 53 N00001507 (The Mount ward) 53 N00001498 (The Mount ward) 54	N00000873 (Ballymacarrett ward)	41
N00001481 (Sydenham ward) 44 N00001501 (The Mount ward) 46 N00001509 (The Mount ward) 48 N00001268 (Island ward) 51 N00001507 (The Mount ward) 53 N00001498 (The Mount ward) 53 N00001498 (The Mount ward) 54	N00000877 (Ballymacarrett ward)	43
N00001501 (The Mount ward) 45 N00001509 (The Mount ward) 48 N00001268 (Island ward) 51 N00001507 (The Mount ward) 53 N00001498 (The Mount ward) 54	N00001511 (The Mount ward)	44
N00001509 (The Mount ward) 48 N00001268 (Island ward) 51 N00001507 (The Mount ward) 53 N00001498 (The Mount ward) 53 N00001498 (The Mount ward) 54		44
N00001268 (Island ward) 51 N00001507 (The Mount ward) 53 N00001498 (The Mount ward) 54		45
N00001507 (The Mount ward) 53 N00001498 (The Mount ward) 54		48
N00001498 (The Mount ward) 54		51
		53
N00001279 (Knock ward) 60		54
	N00001279 (Knock ward)	60

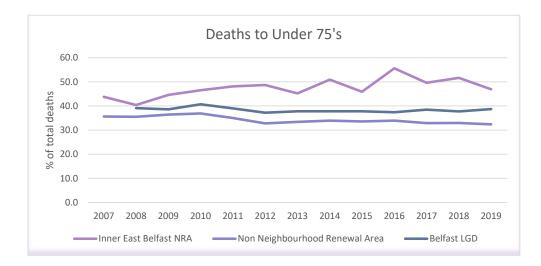
Key:	0-10%	1
	11-20%	2
	21-30%	3
	31-40%	4
	41-50%	5
	51-60%	6
	61-70%	7
	71-80%	8
	81-90%	9
	91-100%	10

SA	Health
N00000880 (Ballymacarrett ward)	612
N00001500 (The Mount ward)	627
N00001610 (Woodstock ward)	628
N00000885 (Ballymacarrett ward)	631
N00000874 (Ballymacarrett ward)	633
N00001620 (Woodstock ward)	637
N00001280 (Knock ward)	643
N00001616 (Woodstock ward)	651
N00001621 (Woodstock ward)	692
N00001613 (Woodstock ward)	726
N00001619 (Woodstock ward)	731
N00001264 (Island ward)	737
N00001513 (The Mount ward)	740
N00001615 (Woodstock ward)	817
N00001607 (Woodstock ward)	823
N00001502 (The Mount ward)	854
N00001604 (Woodstock ward)	866
N00001506 (The Mount ward)	875
N00001618 (Woodstock ward)	880
N00001273 (Island ward)	899
N00001265 (Island ward)	935
N00001480 (Sydenham ward)	941
N00001605 (Woodstock ward)	1,067
N00001505 (The Mount ward)	1,077
N00000994 (Bloomfield ward)	1,090
N00001270 (Island ward)	1,100
N00001499 (The Mount ward)	1,101
N00001608 (Woodstock ward)	1,120
N00000970 (Belmont ward)	1,275
N00001512 (The Mount ward)	1,398
N00001510 (The Mount ward)	1,431
N00001609 (Woodstock ward)	1,454

SA	Health
N00001271 (Island ward)	1,506
N00001606 (Woodstock ward)	1,673
N00001263 (Island ward)	1,809
N00001622 (Woodstock ward)	1,828
N00001269 (Island ward)	2,240
N00001272 (Island ward)	2,813
N00001617 (Woodstock ward)	3,022

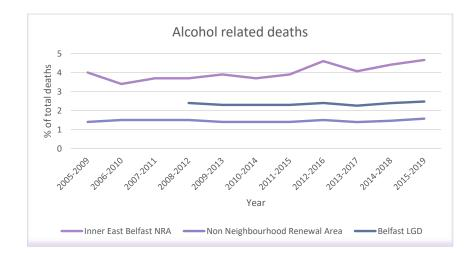
Within the MDM2017, the Health domain has eight indicators:			
	NI Average	Inner East Belfast	
<u>Health Indicators</u> Standardised preventable death ratio (excluding suicides)	100	200	
Standardised physical health-related benefit ratio	100	153	
Standardised ratio of cancer registrations	100	111	
Standardised emergency admission ratio	100	154	
Proportion of Singleton Births with Low Birth Weight (%)	4.4	7	
Standardised ratio of childrens dental extractions	100	133	
Standardised ratio of people on multiple prescriptions on a regular basis	100	136	
Standardised ratio of people with long-term health problem or disability	100	125	

Deaths to under 75s	2005	2006	2007	2008	2009	2010	2011	2012	2013	2014	2015	2016	2017	2018	2019
Inner East Belfast NRA	47.1	41.7	43.8	40.4	44.6	46.5	48.1	48.7	45.2	50.9	45.9	55.6	49.6	51.6	46.9
Non Neighbourhood Renewal Area	47.3	36.3	35.6	35.5	36.4	36.9	35.0	32.8	33.4	33.9	33.6	33.9	32.9	32.9	32.4
Belfast LGD				39.1	38.6	40.7	39.0	37.2	37.8	37.8	37.8	37.4	38.5	37.7	38.7



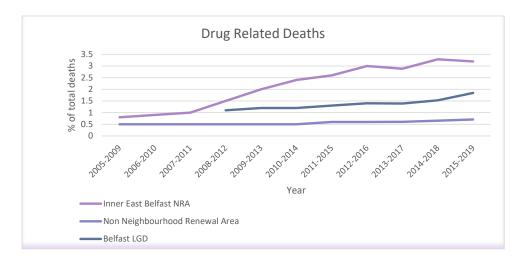
Alcohol related deaths

Alcohol related deaths	2005-2009	2006-2010	2007-2011	2008-2012	2009-2013	2010-2014	2011-2015	2012-2016	2013-2017	2014-2018	2015-2019
Inner East Belfast NRA	4.0	3.4	3.7	3.7	3.9	3.7	3.9	4.6	4.1	4.4	4.7
Non Neighbourhood Renewal Area	1.4	1.5	1.5	1.5	1.4	1.4	1.4	1.5	1.4	1.5	1.6
Belfast LGD				2.4	2.3	2.3	2.3	2.4	2.3	2.4	2.5



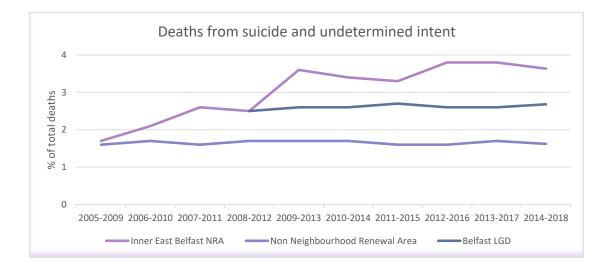
Drug related deaths

Drug related deaths	2005-2009	2006-2010	2007-2011	2008-2012	2009-2013	2010-2014	2011-2015	2012-2016	2013-2017	2014-2018	2015-2019
Inner East Belfast NRA	0.8	0.9	1.0	1.5	2.0	2.4	2.6	3.0	2.9	3.3	3.2
Non Neighbourhood Renewal Area	0.5	0.5	0.5	0.5	0.5	0.5	0.6	0.6	0.6	0.7	0.7
Belfast LGD				1.1	1.2	1.2	1.3	1.4	1.4	1.5	1.8



Deaths from suicide and undetermined intent

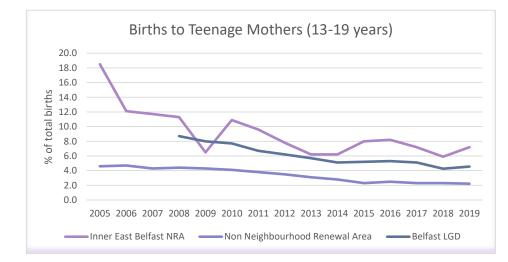
Deaths from suicide and undetermined intent	2005-2009	2006-2010	2007-2011	2008-2012	2009-2013	2010-2014	2011-2015	2012-2016	2013-2017	2014-2018
Inner East Belfast NRA	1.7	2.1	2.6	2.5	3.6	3.4	3.3	3.8	3.8	3.6
Non Neighbourhood Renewal Area	1.6	1.7	1.6	1.7	1.7	1.7	1.6	1.6	1.7	1.6
Belfast LGD				2.5	2.6	2.6	2.7	2.6	2.6	2.7



Births to teenage mothers

Births to Teenage Mothers (13-19 years)	2005	2006	2007	2008	2009	2010	2011	2012	2013	2014	2015	2016	2017	2018	2019
Inner East Belfast NRA	18.5	12.1	11.7	11.3	6.5	10.9	9.6	7.8	6.2	6.2	8.0	8.2	7.2	5.9	7.2
Non Neighbourhood Renewal Area	4.6	4.7	4.3	4.4	4.3	4.1	3.8	3.5	3.1	2.8	2.3	2.5	2.3	2.3	2.2
Belfast LGD				8.7	8.0	7.7	6.7	6.2	5.7	5.1	5.2	5.3	5.1	4.3	4.6

(% of total births)



Education, skills and Training Domain

The following table highlights how each small area within Inner East Belfast has ranked under the Education domain. The colour key indicates which areas are in which decile for deprivation.

SA	Education, Skills and Training
N00001267 (Island ward)	11
N00000878 (Ballymacarrett ward)	12
N00001503 (The Mount ward)	14
N00001511 (The Mount ward)	20
N00000882 (Ballymacarrett ward)	21
N00001504 (The Mount ward)	38
N00001506 (The Mount ward)	39
N00001264 (Island ward)	42
N00000883 (Ballymacarrett ward)	50
N00001501 (The Mount ward)	79
N00001812 (Cregagh ward)	84
N00001618 (Woodstock ward)	94
N00001266 (Island ward)	105
N00001620 (Woodstock ward)	119
N00001499 (The Mount ward)	123
N00001507 (The Mount ward)	125
N00001512 (The Mount ward)	126
N00000877 (Ballymacarrett ward)	129
N00001268 (Island ward)	134
N00001612 (Woodstock ward)	136
N00001481 (Sydenham ward)	144
N00001608 (Woodstock ward)	152
N00001502 (The Mount ward)	159
N00000875 (Ballymacarrett ward)	194
N00001605 (Woodstock ward)	205
N00001505 (The Mount ward)	207
N00001498 (The Mount ward)	296

Key:	0-10%	1
	11-20%	2
	21-30%	3
	31-40%	4
	41-50%	5
	51-60%	6
	61-70%	7
	71-80%	8
	81-90%	9
	91-100%	10

SA	Education, Skills and Training
N00001614 (Woodstock ward)	307
N00000879 (Ballymacarrett ward)	341
N00001613 (Woodstock ward)	357
N00000881 (Ballymacarrett ward)	372
N00000873 (Ballymacarrett ward)	402
N00000880 (Ballymacarrett ward)	410
N00000885 (Ballymacarrett ward)	429
N00001615 (Woodstock ward)	432
N00001616 (Woodstock ward)	438
N00001607 (Woodstock ward)	455
N00000876 (Ballymacarrett ward)	469
N00000994 (Bloomfield ward)	501
N00001621 (Woodstock ward)	513
N00001265 (Island ward)	527
N00001280 (Knock ward)	539
N00001508 (The Mount ward)	550
N00001513 (The Mount ward)	561
N00001619 (Woodstock ward)	600
N00001611 (Woodstock ward)	631
N00001509 (The Mount ward)	687
N00001500 (The Mount ward)	820
N00000874 (Ballymacarrett ward)	925
N00001604 (Woodstock ward)	929
N00001609 (Woodstock ward)	987
N00001480 (Sydenham ward)	1,007
N00001279 (Knock ward)	1,075
N00001269 (Island ward)	1,104
N00001273 (Island ward)	1,244
N00000970 (Belmont ward)	1,262
N00001622 (Woodstock ward)	1,286
N00000884 (Ballymacarrett ward)	1,294
N00001271 (Island ward)	1,356

Inner East Belfast Neighbourhood Renewal Area - Area Profile Report

SA	Education, Skills and Training
N00001617 (Woodstock ward)	1,371
N00001510 (The Mount ward)	1,402
N00001270 (Island ward)	1,549
N00001606 (Woodstock ward)	1,744
N00001263 (Island ward)	1,904
N00001610 (Woodstock ward)	2,686
N00001272 (Island ward)	2,839

Within the MDM2017, the Education domain has eight indicators:

NI	Inner East
Average	Belfast

<u>Education Indicators</u> Proportion of primary schools with SEN stages 3-5	9.1 %	13%	
Absenteeism at Primary Schools	4.6%	7%	
Proportion of school leavers not achieving 5 or more GCSES at A*-C (or equiv) including Maths and English	35.7%	65%	
Proportions of those leaving school aged 16,17 and 18 not entering Education, Employment or Training	2.8%	4%	
Proportions of 18-21 year olds who have not enrolled in Higher Education Courses at Higher / Further education establishments	63.9%	87%	
Proportion of post-primary pupils with SEN stages 3-5	8.7%	14%	
Absenteeism at post-primary schools	6.5%	11%	
Proportions of working age adults (25-64) with no or low levels of qualification	35.6%	48%	

Key Stage 1 Maths

Achieving KS1 level 2 or above Maths	2005/06	2006/07	2007/08	2008/09	2009/10	2010/11	2011/12
Inner East Belfast NRA	89.8	80.3	82.3	88.9	84.5	89.8	89.3
Non Neighbourhood Renewal Area	96.1	95.6	95.3	95.7	95.7	95.5	95.8



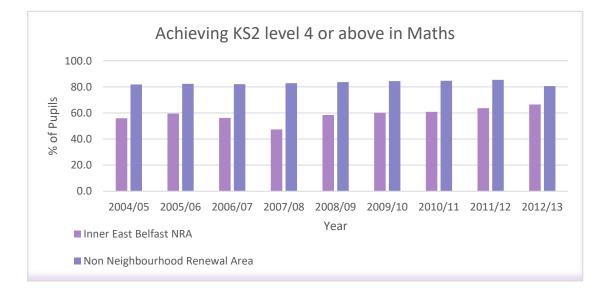
Key Stage 1 English

Achieving KS1 level 2 or above English	2005/06	2006/07	2007/08	2008/09	2009/10	2010/11	2011/12
Inner East Belfast NRA	87.4	83.5	84.7	82.4	81.2	85.3	82.0
Non Neighbourhood Renewal Area	95.3	95.1	94.6	95.0	95.0	94.7	94.8



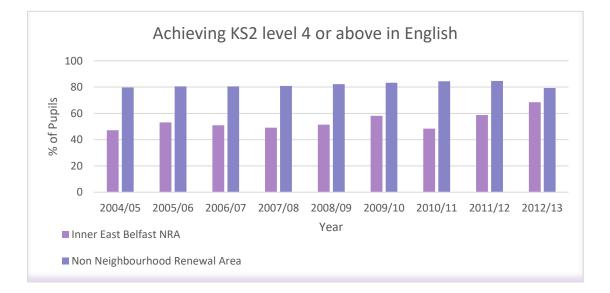
Key Stage 2 Maths

Achieving KS2 level 4 or above Maths	2004/05	2005/06	2006/07	2007/08	2008/09	2009/10	2010/11	2011/12	2012/13
Inner East Belfast NRA	56.0	59.6	56.2	47.4	58.4	60.2	60.9	63.7	66.5
Non Neighbourhood Renewal Area	81.9	82.3	82.1	82.9	83.7	84.4	84.7	85.4	80.7
Belfast LGD									73.6



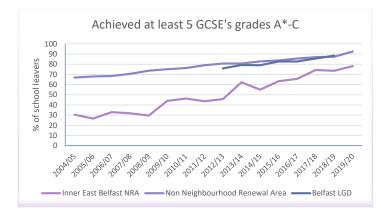
Key Stage 2 English

Achieving KS2 level 4 or above English	2004/05	2005/06	2006/07	2007/08	2008/09	2009/10	2010/11	2011/12	2012/13
Inner East Belfast NRA	47.2	53.1	51.0	49.1	51.4	58.1	48.4	58.8	68.5
Non Neighbourhood Renewal Area	79.7	80.5	80.6	80.9	82.3	83.4	84.4	84.7	79.3
Belfast LGD									71.8



Achieved at least 5 GCSE's grades A*- C (or equiv)	2004/05	2005/06	2006/07	2007/08	2008/09	2009/10	2010/11	2011/12	2012/13	2013/14	2014/15	2015/16	2016/17	2017/18	2018/19	2019/20
Inner East Belfast NRA	30.5	26.6	32.9	31.8	29.6	44.0	46.3	43.6	45.7	62.2	55.0	63.2	65.6	74.3	73.6	78.2
Non Neighbourhood Renewal Area	66.9	67.9	68.4	70.5	73.6	75.1	76.2	79.0	80.7	80.7	82.8	83.7	85.5	86.9	87.3	92.4
Belfast LGD									75.9	79.2	79.0	82.6	82.6	85.6	88.4	

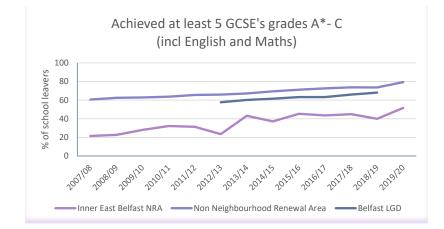
(% of School Leavers)



5 GSCEs including English and Maths

Achieved at least 5 GCSE's grades A*- C (incl English & Maths)	2007/08	2008/09	2009/10	2010/11	2011/12	2012/13	2013/14	2014/15	2015/16	2016/17	2017/18	2018/19	2019/20
Inner East Belfast NRA	21.5	22.6	28.0	32.1	31.3	23.5	43.2	37.1	45.3	43.6	44.9	39.9	51.6
Non Neighbourhood Renewal Area	60.6	62.4	62.8	63.6	65.6	65.9	67.1	69.4	71.2	72.7	73.7	73.6	79.4
Belfast LGD						57.7	60.2	61.5	63.3	63.3	65.9	68.1	

(% of School Leavers)



No GCSEs

Highest Qualification: No GCSEs	2004/05	2005/06	2006/07	2007/08	2008/09	2009/10	2010/11	2011/12
Inner East Belfast NRA	16.3	9.4	11.5	11.2	8.5	9.5	6.3	5.3
Non Neighbourhood Renewal Area	3.7	3.5	3.2	3.1	2.2	1.5	1.8	1.4

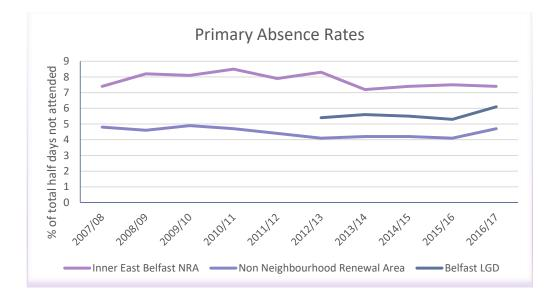
(% of School Leavers)



Primary absence rates

Primary Absence Rates	2007/08	2008/09	2009/10	2010/11	2011/12	2012/13	2013/14	2014/15	2015/16	2016/17
Inner East Belfast NRA	7.4	8.2	8.1	8.5	7.9	8.3	7.2	7.4	7.5	7.4
Non Neighbourhood Renewal Area	4.8	4.6	4.9	4.7	4.4	4.1	4.2	4.2	4.1	4.7
Belfast LGD						5.4	5.6	5.5	5.3	6.1

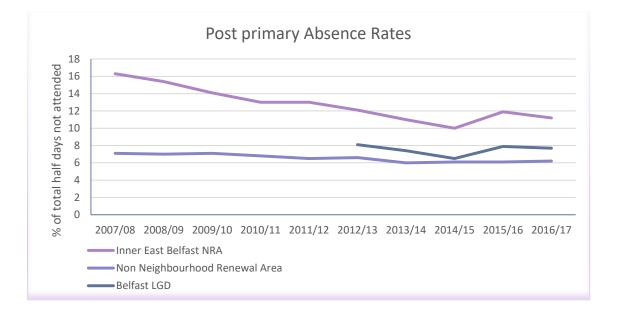
(% total half days not attended)



Post primary absence rates

Post Primary Absence Rates	2007/08	2008/09	2009/10	2010/11	2011/12	2012/13	2013/14	2014/15	2015/16	2016/17
Inner East Belfast NRA	16.3	15.4	14.1	13.0	13.0	12.1	11.0	10.0	11.9	11.2
Non Neighbourhood Renewal Area	7.1	7.0	7.1	6.8	6.5	6.6	6.0	6.1	6.1	6.2
Belfast LGD						8.1	7.4	6.5	7.9	7.7

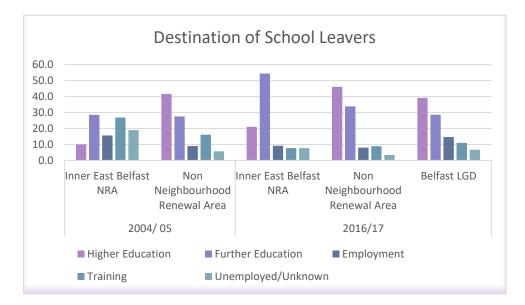
(% total half days not attended)



Destination of school leavers

	2004	/ 05		2016/17	
Destination of School Leavers	Inner East Belfast NRA	Non Neighbourhood Renewal Area	Inner East Belfast NRA	Non Neighbourhood Renewal Area	Belfast LGD
Higher Education	10.0	41.7	21.0	46.0	39.2
Further Education	28.6	27.5	54.4	33.8	28.6
Employment	15.6	9.0	9.2	8.0	14.6
Training	26.8	16.1	7.7	8.9	11.0
Unemployed/Unknown	19.0	5.7	7.7	3.4	6.7

Cells with less than five pupils have been concealed (*) and cells that allow small numbered cells to be calculated have also been concealed (#).



Crime and Disorder Domain

The following table highlights how each small area within Inner East Belfast has ranked under the Crime domain. The colour key indicates which areas are in which decile for deprivation.

SA	Crime and Disorder
N00001503 (The Mount ward)	33
N00000878 (Ballymacarrett ward)	35
N00000882 (Ballymacarrett ward)	36
N00001504 (The Mount ward)	60
N00000880 (Ballymacarrett ward)	62
N00001500 (The Mount ward)	86
N00001513 (The Mount ward)	89
N00001502 (The Mount ward)	115
N00001501 (The Mount ward)	129
N00001812 (Cregagh ward)	204
N00001481 (Sydenham ward)	209
N00001605 (Woodstock ward)	212
N00001616 (Woodstock ward)	222
N00000994 (Bloomfield ward)	257
N00000875 (Ballymacarrett ward)	286
N00000874 (Ballymacarrett ward)	326
N00001508 (The Mount ward)	343
N00001614 (Woodstock ward)	344
N00001604 (Woodstock ward)	346
N00001615 (Woodstock ward)	347
N00001619 (Woodstock ward)	368
N00001613 (Woodstock ward)	407
N00000881 (Ballymacarrett ward)	418
N00001511 (The Mount ward)	424
N00001505 (The Mount ward)	432
N00001267 (Island ward)	453
N00001512 (The Mount ward)	458

Key:	0-10%	1
	11-20%	2
	21-30%	3
	31-40%	4
	41-50%	5
	51-60%	6
	61-70%	7
	71-80%	8
	81-90%	9
	91-100%	10

SA	Crime and Disorder
N00000884 (Ballymacarrett ward)	461
N00000876 (Ballymacarrett ward)	479
N00001509 (The Mount ward)	482
N00001620 (Woodstock ward)	484
N00001266 (Island ward)	497
N00001506 (The Mount ward)	515
N00001507 (The Mount ward)	560
N00001621 (Woodstock ward)	577
N00001610 (Woodstock ward)	584
N00001608 (Woodstock ward)	624
N00000885 (Ballymacarrett ward)	685
N00001611 (Woodstock ward)	710
N00001622 (Woodstock ward)	735
N00001499 (The Mount ward)	744
N00001271 (Island ward)	763
N00000879 (Ballymacarrett ward)	776
N00001609 (Woodstock ward)	787
N00001612 (Woodstock ward)	812
N00001510 (The Mount ward)	815
N00001618 (Woodstock ward)	821
N00001498 (The Mount ward)	832
N00000883 (Ballymacarrett ward)	899
N00001264 (Island ward)	901
N00001263 (Island ward)	911
N00001617 (Woodstock ward)	991
N00000873 (Ballymacarrett ward)	1,046
N00001279 (Knock ward)	1,090
N00000877 (Ballymacarrett ward)	1,129
N00001268 (Island ward)	1,222
N00001269 (Island ward)	1,250
N00001265 (Island ward)	1,379
N00001273 (Island ward)	1,408

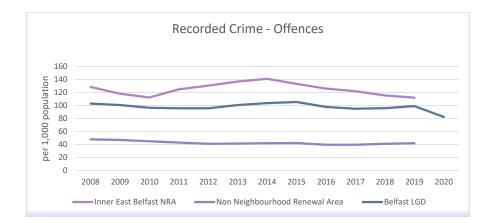
SA	Crime and Disorder
N00001272 (Island ward)	1,471
N00001607 (Woodstock ward)	1,492
N00001606 (Woodstock ward)	1,596
N00001270 (Island ward)	1,738
N00001280 (Knock ward)	1,869
N00000970 (Belmont ward)	2,405
N00001480 (Sydenham ward)	4,211

Within the MDM2017, the Crime domain has seven indicators:

	NI Average	Inner East Belfast	
<u>Crime Indicators</u> Rate of violence (including sexual offences), robbery and public order	15.6	30	
Rate of Burglary	3.9	5	
Rate of Vehicle Crime	2.2	3	
Rate of Criminal Damage and Arson	8.9	18	
Rate of Theft	6.8	15	
Rate of Deliberate Primary and Secondary Fires	3.1	5	
Rate of Anti-social Behaviour incidents	27.8	44	

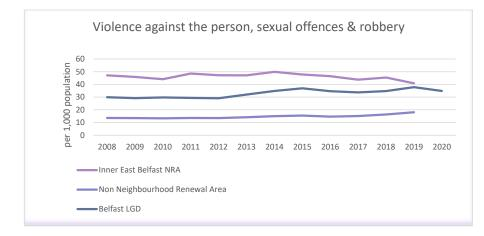
Recorded crime

Recorded crime - offences	2003	2004	2005	2006	2007	2008	2009	2010	2011	2012	2013	2014	2015	2016	2017	2018	2019	2020
Inner East Belfast NRA	143.7	119.2	122.3	111.2	121.9	128.6	117.9	112.2	124.9	130.6	136.9	141.0	133.1	125.9	121.8	115.5	111.9	
Non Neighbourhood Renewal Area	60.3	55.3	56.6	54.5	47.5	47.8	46.8	44.9	42.9	40.9	41.4	41.9	42.1	39.5	39.5	40.9	42.0	
Belfast LGD	120.4	112.3	111.8	112.5	101.7	102.8	100.6	96.3	95.6	95.6	100.7	103.6	105.3	97.7	94.9	95.8	98.9	82.2



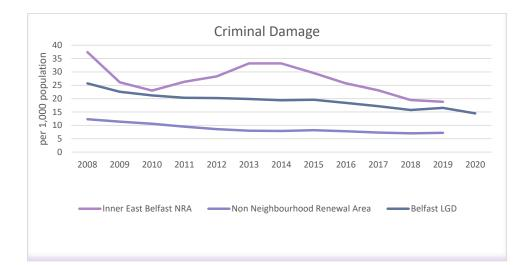
Violence against the person, sexual offences and robbery

Violence against the person, sexual offences and robbery	2003	2004	2005	2006	2007	2008	2009	2010	2011	2012	2013	2014	2015	2016	2017	2018	2019	2020
Inner East Belfast NRA	42.1	34.3	37.9	39.8	48.2	47.1	45.9	44.1	48.5	47.2	47.1	49.9	47.8	46.5	43.7	45.4	40.9	
Non Neighbourhood Renewal Area	14.8	14.8	15.3	15.3	13.6	13.6	13.5	13.3	13.6	13.5	14.2	15.0	15.5	14.6	15.1	16.4	18.1	
Belfast LGD	29.5	28.4	31.2	32.2	29.8	29.9	29.2	29.7	29.4	29.1	32.0	34.8	36.9	34.7	33.7	34.8	37.8	34.8

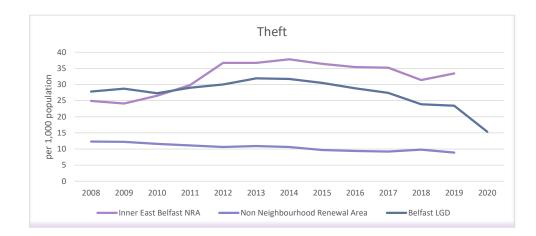


Criminal damage

Criminal damage	2003	2004	2005	2006	2007	2008	2009	2010	2011	2012	2013	2014	2015	2016	2017	2018	2019	2020
Inner East Belfast NRA	38.3	30.6	38.5	31.4	33.3	37.4	26.1	23.0	26.3	28.3	33.2	33.2	29.6	25.7	23.1	19.5	18.8	
Non Neighbourhood Renewal Area	15.5	15.1	16.1	16.8	13.8	12.3	11.4	10.6	9.5	8.6	8.0	7.9	8.2	7.8	7.3	7.0	7.2	
Belfast LGD	30.0	27.7	31.6	31.8	26.9	25.7	22.6	21.2	20.3	20.2	19.9	19.4	19.6	18.4	17.2	15.7	16.5	14.5

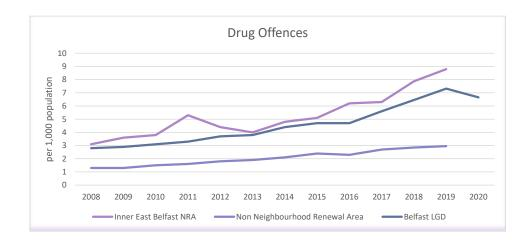


Theft	2003	2004	2005	2006	2007	2008	2009	2010	2011	2012	2013	2014	2015	2016	2017	2018	2019	2020
Inner East Belfast NRA	43.2	35.0	27.7	26.4	24.3	24.9	24.1	26.5	29.8	36.7	36.7	37.8	36.4	35.4	35.2	31.4	33.4	
Non Neighbourhood Renewal Area	18.1	15.3	14.5	13.2	11.3	12.3	12.2	11.6	11.1	10.6	10.9	10.6	9.7	9.4	9.2	9.8	8.9	
Belfast LGD	42.8	38.2	32.2	31.8	27.9	27.8	28.7	27.3	29.0	30.0	31.9	31.7	30.5	28.8	27.4	23.8	23.4	15.3



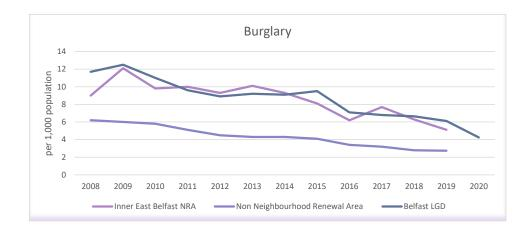
Drug offences

Drug offences	2003	2004	2005	2006	2007	2008	2009	2010	2011	2012	2013	2014	2015	2016	2017	2018	2019	2020
Inner East Belfast NRA	3.5	3.0	2.3	1.5	2.7	3.1	3.6	3.8	5.3	4.4	4.0	4.8	5.1	6.2	6.3	7.9	8.8	
Non Neighbourhood Renewal Area	1.3	1.3	1.4	1.1	1.2	1.3	1.3	1.5	1.6	1.8	1.9	2.1	2.4	2.3	2.7	2.9	3.0	
Belfast LGD	2.0	1.9	2.0	2.0	2.3	2.8	2.9	3.1	3.3	3.7	3.8	4.4	4.7	4.7	5.6	6.5	7.3	6.6



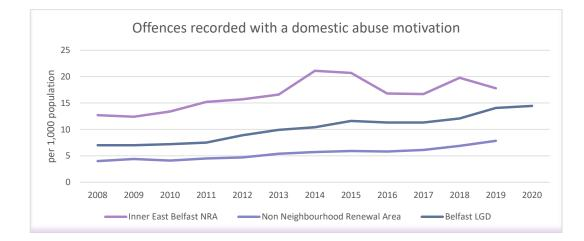
Burglary

Burglary	2003	2004	2005	2006	2007	2008	2009	2010	2011	2012	2013	2014	2015	2016	2017	2018	2019	2020
Inner East Belfast NRA	13.7	13.3	10.6	7.7	9.4	9.0	12.1	9.8	10.0	9.3	10.1	9.3	8.1	6.2	7.7	6.3	5.1	
Non Neighbourhood Renewal Area	9.0	7.1	6.8	5.9	5.8	6.2	6.0	5.8	5.1	4.5	4.3	4.3	4.1	3.4	3.2	2.8	2.7	
Belfast LGD	13.0	13.0	10.3	10.6	11.1	11.7	12.5	11.0	9.6	8.9	9.2	9.1	9.5	7.1	6.8	6.6	6.1	4.3



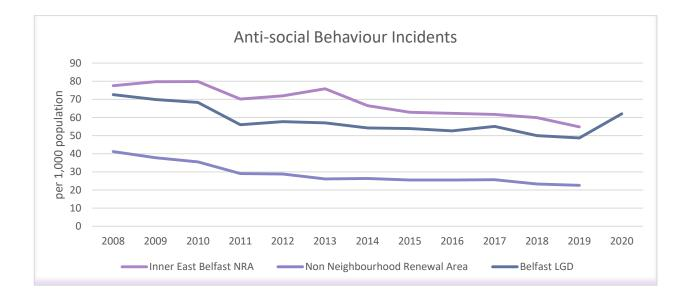
Offences Recorded with a Domestic Abuse Motivation

Offences Recorded with a Domestic Abuse Motivation	2005	2006	2007	2008	2009	2010	2011	2012	2013	2014	2015	2016	2017	2018	2019	2020
Inner East Belfast NRA	13.6	13.1	12.2	12.7	12.4	13.4	15.2	15.7	16.6	21.1	20.7	16.8	16.7	19.8	17.8	
Non Neighbourhood Renewal Area	5.0	4.7	4.1	4.0	4.4	4.1	4.5	4.7	5.4	5.7	5.9	5.8	6.1	6.9	7.8	
Belfast LGD	8.7	8.0	7.8	7.0	7.0	7.2	7.5	8.9	9.9	10.4	11.6	11.3	11.3	12.1	14.1	14.4



Anti-social behaviour

Anti-Social Behaviour Incidents	2008	2009	2010	2011	2012	2013	2014	2015	2016	2017	2018	2019	2020
Inner East Belfast NRA	77.5	79.7	79.8	70.2	71.9	75.8	66.5	62.9	62.3	61.7	59.9	54.8	
Non Neighbourhood Renewal Area	41.2	37.8	35.5	29.1	28.8	26.1	26.4	25.5	25.5	25.7	23.3	22.6	
Belfast LGD	72.6	69.9	68.3	56.0	57.7	57.0	54.2	53.9	52.6	55.1	50.0	48.7	62.0



Living Environment Domain

The following table highlights how each small area within Inner East Belfast has ranked under the Living domain. The colour key indicates which areas are in which decile for deprivation.

SA	Living Environment
N00001607 (Woodstock ward)	2
N00001622 (Woodstock ward)	14
N00001617 (Woodstock ward)	29
N00001605 (Woodstock ward)	79
N00001513 (The Mount ward)	90
N00001609 (Woodstock ward)	92
N00001619 (Woodstock ward)	97
N00001621 (Woodstock ward)	121
N00001506 (The Mount ward)	163
N00001616 (Woodstock ward)	245
N00001606 (Woodstock ward)	249
N00001608 (Woodstock ward)	270
N00001511 (The Mount ward)	276
N00001512 (The Mount ward)	286
N00001604 (Woodstock ward)	289
N00001614 (Woodstock ward)	321
N00001620 (Woodstock ward)	339
N00001507 (The Mount ward)	366
N00001618 (Woodstock ward)	447
N00001499 (The Mount ward)	481
N00001504 (The Mount ward)	504
N00001270 (Island ward)	513
N00001510 (The Mount ward)	522
N00001269 (Island ward)	541
N00001264 (Island ward)	544
N00001272 (Island ward)	589
N00001500 (The Mount ward)	596

Key:	0-10%	1
	11-20%	2
	21-30%	3
	31-40%	4
	41-50%	5
	51-60%	6
	61-70%	7
	71-80%	8
	81-90%	9
	91-100%	10

SA	Living Environment
N00001502 (The Mount ward)	657
N00001613 (Woodstock ward)	708
N00001280 (Knock ward)	804
N00001273 (Island ward)	808
N00001508 (The Mount ward)	856
N00001615 (Woodstock ward)	867
N00000882 (Ballymacarrett ward)	890
N00000880 (Ballymacarrett ward)	921
N00000885 (Ballymacarrett ward)	1,065
N00000879 (Ballymacarrett ward)	1,111
N00001271 (Island ward)	1,119
N00000883 (Ballymacarrett ward)	1,129
N00001505 (The Mount ward)	1,161
N00001498 (The Mount ward)	1,175
N00001263 (Island ward)	1,327
N00000994 (Bloomfield ward)	1,333
N00001503 (The Mount ward)	1,411
N00000873 (Ballymacarrett ward)	1,485
N00001279 (Knock ward)	1,491
N00000876 (Ballymacarrett ward)	1,706
N00001501 (The Mount ward)	1,723
N00000881 (Ballymacarrett ward)	1,766
N00001812 (Cregagh ward)	1,991
N00001509 (The Mount ward)	2,125
N00001265 (Island ward)	2,220
N00000875 (Ballymacarrett ward)	2,231
N00000874 (Ballymacarrett ward)	3,069
N00001612 (Woodstock ward)	3,417
N00001481 (Sydenham ward)	3,427
N00001480 (Sydenham ward)	3,835
N00000878 (Ballymacarrett ward)	3,883
N00001611 (Woodstock ward)	3,925

SA	Living Environment
N00001268 (Island ward)	4,034
N00001267 (Island ward)	4,202
N00000970 (Belmont ward)	4,210
N00001610 (Woodstock ward)	4,259
N00000877 (Ballymacarrett ward)	4,308
N00001266 (Island ward)	4,416
N00000884 (Ballymacarrett ward)	4,495

Within the MDM2017, the Living domain has nine indicators:

	NI Average	Inner East Belfast	
<u>Living Environment Indicators</u> Proportion of domestic dwellings that are unfit	2.4%	2%	
Proportion of domestic dwellings in a state of disrepair	15.8%	16%	
Proportion of domestic dwellings with (1) modern boiler or (2) loft insulation and double glazing	26.9%	25%	
Proportion of population in overcrowded households	3.9%	6%	
Proportion of population with a disability without adaptations to dwellings	83.8%	78%	
Proportion of domestic dwellings with Local Area Problem Scores	2.5%	7%	
Standardised ratio of road defects	100	183	
Rate of Road Traffic Collisions *	4.2	5	
Proportion of properties in flood risk area	2.5%	2%	Ī

Access to Services Domain

The following table highlights how each small area within Inner East Belfast has ranked under the Access to Services domain. The colour key indicates which areas are in which decile for deprivation.

SA	Access to Services
N00001265 (Island ward)	1,632
N00001279 (Knock ward)	1,786
N00001480 (Sydenham ward)	1,905
N00001280 (Knock ward)	2,138
N00001481 (Sydenham ward)	2,537
N00000874 (Ballymacarrett ward)	2,538
N00000970 (Belmont ward)	2,631
N00001264 (Island ward)	2,898
N00001263 (Island ward)	3,108
N00001268 (Island ward)	3,140
N00001266 (Island ward)	3,290
N00001498 (The Mount ward)	3,296
N00000882 (Ballymacarrett ward)	3,319
N00000994 (Bloomfield ward)	3,360
N00001503 (The Mount ward)	3,397
N00001607 (Woodstock ward)	3,453
N00001501 (The Mount ward)	3,456
N00001271 (Island ward)	3,484
N00000880 (Ballymacarrett ward)	3,493
N00000877 (Ballymacarrett ward)	3,502
N00001502 (The Mount ward)	3,544
N00001504 (The Mount ward)	3,565
N00001267 (Island ward)	3,579
N00001511 (The Mount ward)	3,621
N00001609 (Woodstock ward)	3,637
N00000885 (Ballymacarrett ward)	3,675
N00000883 (Ballymacarrett ward)	3,687

Key:	0-10%	1
	11-20%	2
	21-30%	3
	31-40%	4
	41-50%	5
	51-60%	6
	61-70%	7
	71-80%	8
	81-90%	9
	91-100%	10

SA	Access to Services
N00001508 (The Mount ward)	3,709
N00001505 (The Mount ward)	3,774
N00001509 (The Mount ward)	3,775
N00000875 (Ballymacarrett ward)	3,792
N00000881 (Ballymacarrett ward)	3,831
N00000873 (Ballymacarrett ward)	3,854
N00001608 (Woodstock ward)	3,855
N00000876 (Ballymacarrett ward)	3,917
N00000884 (Ballymacarrett ward)	4,025
N00001618 (Woodstock ward)	4,039
N00001610 (Woodstock ward)	4,112
N00001606 (Woodstock ward)	4,192
N00001622 (Woodstock ward)	4,229
N00001614 (Woodstock ward)	4,257
N00001604 (Woodstock ward)	4,307
N00001812 (Cregagh ward)	4,327
N00001506 (The Mount ward)	4,336
N00001621 (Woodstock ward)	4,347
N00001617 (Woodstock ward)	4,351
N00001605 (Woodstock ward)	4,356
N00000878 (Ballymacarrett ward)	4,374
N00001612 (Woodstock ward)	4,390
N00001270 (Island ward)	4,404
N00001611 (Woodstock ward)	4,411
N00001507 (The Mount ward)	4,422
N00001513 (The Mount ward)	4,434
N00001272 (Island ward)	4,456
N00001615 (Woodstock ward)	4,460
N00000879 (Ballymacarrett ward)	4,462
N00001620 (Woodstock ward)	4,468
N00001619 (Woodstock ward)	4,472
N00001510 (The Mount ward)	4,480

SA	Access to Services
N00001512 (The Mount ward)	4,498
N00001616 (Woodstock ward)	4,502
N00001273 (Island ward)	4,504
N00001500 (The Mount ward)	4,510
N00001269 (Island ward)	4,525
N00001613 (Woodstock ward)	4,529
N00001499 (The Mount ward)	4,531

Within the MDM2017, the Access to Services has three indicators:

	NI Average	Inner East Belfast	
Access to Services Indicators Service-weighted fasted travel time by private transport	N/A	N/A	
Service-weighted fasted travel time by public transport	N/A	N/A	
Proportion of properties with broadband speed below 10 Mb/s	10.4%	4%	

Gap table

	Baseline				Latest Year				Gap	Positive or
	Year	Inner East Belfast NRA	Non-NRA	Baseline GAP[1]	Year	Inner East Belfast NRA	Non-NRA	Current Gap [1]	variance	Negative change
Economic Renewal (% of eligible population)										
Job Seekers Allowance	2003	5.6	2.5	-3.1	2018	4.0	1.9	-2.1	1.0	
Income Support	2004	20.9	6.4	-14.5	2018	5.4	2.1	-3.3	11.2	1
Incapacity Benefit	2005	8.7	5.7	-3.0	2014	0.4	0.3	-0.1	2.9	
Employment Support Allowance	2011	3.1	1.9	-1.2	2018	17.2	9.1	-8.1	-6.9	+
Disability Living Allowance	2003	14.7	7.3	-7.4	2018	11.5	7.5	-4.0	3.4	
State Pension Credit	2005	59.1	33.8	-25.3	2017	46.5	22.3	-24.2	1.1	
Social Renewal										
Education (%)										
Maths Percentage achieving Key Stage 1 Level 2	2005/06	89.8	96.1	-6.3	2011/12	89.3	95.8	-6.5	-0.2	+
English Percentage achieving Key Stage 1 Level 2	2005/06	87.4	95.3	-7.9	2011/12	82.0	94.8	-12.8	-4.9	+
Maths Percentage achieving Key Stage 2 Level 4	2004/05	56.0	81.9	-25.9	2012/13	66.5	80.7	-14.2	11.7	
English Percentage achieving Key Stage 2 Level 4	2004/05	47.2	79.7	-32.5	2012/13	68.5	79.3	-10.8	21.7	
Percentage achieving 5+ GCSE A* - C	2004/05	30.5	66.9	-36.4	2016/17	65.6	85.5	-19.9	16.5	1
Percentage achieving 5+ GCSE A* - C inc English and Maths	2007/08	21.5	60.6	-39.1	2016/17	43.6	72.7	-29.1	10.0	1
School leavers with no GCSEs	2004/05	16.3	3.7	-12.6	2011/12	5.3	1.4	-3.9	8.7	†

[1] A positive value for the Gap indicates the NRA is in a more desirable position than the Non-NRA's. Conversely, a negative value for the Gap indicates the NRA is in a less desirable position than the Non-NRA's.

Gap table

	Baseline				Latest Year				Gap	Positive or
	Year	Inner East Belfast NRA	Non-NRA	Baseline GAP[1]	Year	Inner East Belfast NRA	Non-NRA	Current Gap [1]	variance	Negative change
Social Renewal										
Health										
Deaths Under 75 (% total deaths)	2005	47.1	47.3	0.2	2017	49.6	32.9	-16.7	-16.9	+
Alcohol Related Deaths (% total deaths)	2005-2009	4.0	1.4	-2.6	2012-2016	4.6	1.5	-3.1	-0.5	+
Drug Related Deaths (% total deaths)	2005-2009	0.8	0.5	-0.3	2013-2017	2.9	0.6	-2.3	-2.0	+
Deaths from Suicide and Undetermined Intent (% total deaths)	2005-2009	1.7	1.6	-0.1	2013-2017	3.8	1.7	-2.1	-2.0	+
Teenage Births (% total births)	2005	18.5	4.6	-13.9	2017	7.2	2.3	-4.9	9.0	
Crime/Anti-social behaviour (per 1,000 population)										
Recorded Crime - Offences	2003	143.7	60.3	-83.4	2018	115.6	41.1	-74.5	8.9	
Violence against the person, sexual offences and robbery	2003	42.1	14.8	-27.3	2018	45.5	16.5	-29.0	-1.7	+
Burglary	2003	13.7	9.0	-4.7	2018	6.3	2.8	-3.5	1.2	
Theft	2003	43.2	18.1	-25.1	2018	31.4	9.9	-21.5	3.6	
Criminal damage	2003	38.3	15.5	-22.8	2018	19.5	7.1	-12.4	10.4	
Drug offences	2003	3.5	1.3	-2.2	2018	7.9	2.9	-5.0	-2.8	+
Anti-Social Behaviour	2008	77.5	41.2	-36.3	2018	60.0	23.5	-36.5	-0.2	+
Offences Recorded with a Domestic Abuse Motivation	2005	13.6	5.0	-8.6	2018	19.8	6.9	-12.9	-4.3	+

[1] A positive value for the Gap indicates the NRA is in a more desirable position than the Non-NRA's. Conversely, a negative value for the Gap indicates the NRA is in a less desirable position than the Non-NRA's.

This appendix contains a link to all available datasets across all themes for Neighbourhood Renewal Areas

Theme Access to Services	Publication Car or Van Availability https://www.ninis2.nisra.gov.uk/public/ViewDataSet.aspx?ds=4044&lh=42&yn=2011& 3&sn=Neighbourhood%20Renewal&yearfilter=	Year(s) 2011 &sk=-
	Cars Licensed - Private & Company https://www.ninis2.nisra.gov.uk/public/ViewDataSet.aspx?ds=9563&Ih=42&yn=2015- 3&sn=Neighbourhood%20Renewal&yearfilter=	2015-2018 2018&sk=-
	Cars or Vans https://www.ninis2.nisra.gov.uk/public/ViewDataSet.aspx?ds=5351&lh=42&yn=2001& 3&sn=Neighbourhood%20Renewal&yearfilter=	2001 &sk=-
	Proximity to Services NIMDM Measure https://www.ninis2.nisra.gov.uk/public/ViewDataSet.aspx?ds=3652&lh=42&yn=2010& 3&sn=Neighbourhood%20Renewal&yearfilter=	2010 &sk=-
Theme Community Well-Being	Publication Anti-Social Behaviour Incidents Recorded by the Police <u>https://www.ninis2.nisra.gov.uk/public/ViewDataSet.aspx?ds=10181&lh=42&yn=2008</u> <u>3&sn=Neighbourhood%20Renewal&yearfilter=</u>	Year(s) 2008-2019 3-2019&sk=-
	Crimes with a Domestic Abuse Motivation https://www.ninis2.nisra.gov.uk/public/ViewDataSet.aspx?ds=10182&lh=42&yn=2005 3&sn=Neighbourhood%20Renewal&yearfilter=	2005-2019 5-2019&sk=-

	Crimes with a Hate Motivation	2004-2019
	https://www.ninis2.nisra.gov.uk/public/ViewDataSet.aspx?ds=10183&lh=42&yn=2004	1-2019&sk=-
	3&sn=Neighbourhood%20Renewal&yearfilter=	
	Fires - Deliberate	2009-2011
	https://www.ninis2.nisra.gov.uk/public/ViewDataSet.aspx?ds=3926&lh=42&yn=2009-	<u> 2011&sk=-</u>
	3&sn=Neighbourhood%20Renewal&yearfilter=	
	Health and Provision of Unpaid Care	2001
	https://www.ninis2.nisra.gov.uk/public/ViewDataSet.aspx?ds=5354&lh=42&yn=20018	&sk=-
	3&sn=Neighbourhood%20Renewal&yearfilter=	
	Health and Provision of Unpaid Care	2011
	https://www.ninis2.nisra.gov.uk/public/ViewDataSet.aspx?ds=4046&lh=42&yn=20118	-
	3&sn=Neighbourhood%20Renewal&yearfilter=	
	Police Recorded Crime	2001-2019
	https://www.ninis2.nisra.gov.uk/public/ViewDataSet.aspx?ds=10184&lh=42&yn=2001	
	3&sn=Neighbourhood%20Renewal&yearfilter=	
	Road Traffic Collision Casualties by Severity of Injury	2005-2019
	https://www.ninis2.nisra.gov.uk/public/ViewDataSet.aspx?ds=10254&lh=42&yn=2005	
	3&sn=Neighbourhood%20Renewal&yearfilter=	
Theme	Publication	Year(s)
Demographic Information	Age Structure	2001
5.	https://www.ninis2.nisra.gov.uk/public/ViewDataSet.aspx?ds=5350&lh=42&yn=2001	<u>ksk=-</u>
	3&sn=Neighbourhood%20Renewal&yearfilter=	

Age Structure 2011 https://www.ninis2.nisra.gov.uk/public/ViewDataSet.aspx?ds=4043&lh=42&yn=2011&sk=-3&sn=Neighbourhood%20Renewal&yearfilter= Births (Including Births to Teenage Mothers) 2005-2019 https://www.ninis2.nisra.gov.uk/public/ViewDataSet.aspx?ds=10392&lh=42&yn=2005-2019&sk=-3&sn=Neighbourhood%20Renewal&yearfilter= **Child Benefit Claimants** 2000-2013 https://www.ninis2.nisra.gov.uk/public/ViewDataSet.aspx?ds=5542&lh=42&yn=2000-2013&sk=-3&sn=Neighbourhood%20Renewal&yearfilter= **Community Background** 2001 https://www.ninis2.nisra.gov.uk/public/ViewDataSet.aspx?ds=5567&lh=42&yn=2001&sk=-3&sn=Neighbourhood%20Renewal&yearfilter= Household Composition 2001 https://www.ninis2.nisra.gov.uk/public/ViewDataSet.aspx?ds=5355&lh=42&yn=2001&sk=-3&sn=Neighbourhood%20Renewal&yearfilter= Household Composition 2011 https://www.ninis2.nisra.gov.uk/public/ViewDataSet.aspx?ds=4047&lh=42&yn=2011&sk=-3&sn=Neighbourhood%20Renewal&yearfilter= Living Arrangements 2001 https://www.ninis2.nisra.gov.uk/public/ViewDataSet.aspx?ds=5356&lh=42&yn=2001&sk=-3&sn=Neighbourhood%20Renewal&yearfilter=

Living Arrangements	2011
https://www.ninis2.nisra.gov.uk/public/ViewDataSet.aspx?ds=4048&lh=42&yn=2011	<u>&sk=-</u>
<u>3&sn=Neighbourhood%20Renewal&yearfilter=</u>	
	2024
Lone Parent Households with Dependent Children	2001 Picka
https://www.ninis2.nisra.gov.uk/public/ViewDataSet.aspx?ds=5357&lh=42&yn=2001/ 3&sn=Neighbourhood%20Renewal&yearfilter=	<u> </u>
<u>3831-Neighbourhood/izonenewal@yearmter-</u>	
Lone Parent Households with Dependent Children	2011
https://www.ninis2.nisra.gov.uk/public/ViewDataSet.aspx?ds=4049&lh=42&yn=2011	
3&sn=Neighbourhood%20Renewal&yearfilter=	
Marital Status	2001
https://www.ninis2.nisra.gov.uk/public/ViewDataSet.aspx?ds=5358&lh=42&yn=2001	
3&sn=Neighbourhood%20Renewal&yearfilter=	
Marital and Civil Partnership Status	2011
https://www.ninis2.nisra.gov.uk/public/ViewDataSet.aspx?ds=4050&lh=42&yn=2011	<u>&sk=-</u>
3&sn=Neighbourhood%20Renewal&yearfilter=	
Population Estimates: Broad Age Bands	2001-2019
https://www.ninis2.nisra.gov.uk/public/ViewDataSet.aspx?ds=10225&lh=42&yn=200	<u>1-2019&sk=-</u>
3&sn=Neighbourhood%20Renewal&yearfilter=	
Religion or Religion Brought Up In	2011
https://www.ninis2.nisra.gov.uk/public/ViewDataSet.aspx?ds=4053&lh=42&yn=2011	<u>&sk=-</u>
3&sn=Neighbourhood%20Renewal&yearfilter=	

	Religion https://www.ninis2.nisra.gov.uk/public/ViewDataSet.aspx?ds=5361&lh=42&yn=2001	2001 8.ck
	<u>3&sn=Neighbourhood%20Renewal&yearfilter=</u>	<u> </u>
	Retirement Pension Claimants https://www.ninis2.nisra.gov.uk/public/ViewDataSet.aspx?ds=10130&lh=42&yn=199 3&sn=Neighbourhood%20Renewal&yearfilter=	1999-2000, 2002-2020 9-2000,2002-2020&sk=-
	Usually Resident Population https://www.ninis2.nisra.gov.uk/public/ViewDataSet.aspx?ds=5366&lh=42&yn=2001 3&sn=Neighbourhood%20Renewal&yearfilter=	2001 &sk=-
	Usual Resident Population https://www.ninis2.nisra.gov.uk/public/ViewDataSet.aspx?ds=4056&lh=42&yn=2011 3&sn=Neighbourhood%20Renewal&yearfilter=	2011 &sk=-
	Widow's/Bereavement Benefit Claims https://www.ninis2.nisra.gov.uk/public/ViewDataSet.aspx?ds=10160&lh=42&yn=201 2018&sk=10&sn=People%20and%20Places&yearfilter=	2011-2018 <u>1-</u>
Theme Economic Deprivation	Publication Approximated Social Grade - Household Reference Person (HRP) Aged 16 to 64 <u>https://www.ninis2.nisra.gov.uk/public/ViewDataSet.aspx?ds=3432&lh=42&yn=2011- 3&sn=Neighbourhood%20Renewal&yearfilter=</u>	Year(s) 2011 <u>&sk=-</u>
	Attendance Allowance Recipients https://www.ninis2.nisra.gov.uk/public/ViewDataSet.aspx?ds=10259&lh=42&yn=201 3&sn=Neighbourhood%20Renewal&yearfilter=	2011-2020 1-2020&sk=-

Carers Allowance Claimants https://www.ninis2.nisra.gov.uk/public/ViewDataSet.aspx?ds=10113&lh=42&yn=2009 3&sn=Neighbourhood%20Renewal&yearfilter=	2005-2020 5-2020&sk=-
Children in Poverty https://www.ninis2.nisra.gov.uk/public/ViewDataSet.aspx?ds=1605&lh=42&yn=2009 3&sn=Neighbourhood%20Renewal&yearfilter=	2009 <u>&sk=-</u>
Disability Living Allowance Recipients https://www.ninis2.nisra.gov.uk/public/ViewDataSet.aspx?ds=10116&lh=42&yn=2013 3&sn=Neighbourhood%20Renewal&yearfilter=	2011-2020 L-2020&sk=-
Economic Activity - All Persons https://www.ninis2.nisra.gov.uk/public/ViewDataSet.aspx?ds=5353&lh=42&yn=2001 3&sn=Neighbourhood%20Renewal&yearfilter=	2001 <u>&sk=-</u>
Economic Activity https://www.ninis2.nisra.gov.uk/public/ViewDataSet.aspx?ds=4045&lh=42&yn=2011& 3&sn=Neighbourhood%20Renewal&yearfilter=	2011 <u>&sk=-</u>
Employment and Support Allowance Claimants https://www.ninis2.nisra.gov.uk/public/ViewDataSet.aspx?ds=10119&lh=42&yn=2013 3&sn=Neighbourhood%20Renewal&yearfilter=	2011-2020 L-2020&sk=-
Incapacity Benefit Recipients https://www.ninis2.nisra.gov.uk/public/ViewDataSet.aspx?ds=5489&Ih=42&yn=2005- 3&sn=Neighbourhood%20Renewal&yearfilter=	2005-2014 2014&sk=-

Income Deprivation NIMDM Measure	2010
https://www.ninis2.nisra.gov.uk/public/ViewDataSet.aspx?ds=950&lh=42&yn=2010&s 3&sn=Neighbourhood%20Renewal&yearfilter=	<u>SK=-</u>
Income Support Claimants	2000-2020
https://www.ninis2.nisra.gov.uk/public/ViewDataSet.aspx?ds=10265&lh=42&yn=2000)-2020&sk=-
<u>3&sn=Neighbourhood%20Renewal&yearfilter=</u>	
Multiple Disability Benefit Recipients	2005-2014
https://www.ninis2.nisra.gov.uk/public/ViewDataSet.aspx?ds=5498&lh=42&yn=2005-	2014&sk=-
3&sn=Neighbourhood%20Renewal&yearfilter=	
National Statistics Socio-Economic Classification (NS-SeC)	2011
https://www.ninis2.nisra.gov.uk/public/ViewDataSet.aspx?ds=4051&lh=42&yn=2011&	<u> <u>ksk=-</u></u>
<u>3&sn=Neighbourhood%20Renewal&yearfilter=</u>	
Northern Ireland Multiple Deprivation Measure 2010 Output Areas	2010
https://www.ninis2.nisra.gov.uk/public/ViewDataSet.aspx?ds=1478&lh=45&yn=2010&	&sk=-
3&sn=Neighbourhood%20Renewal&yearfilter=	
	2004
NS-Sec - All Persons	2001
https://www.ninis2.nisra.gov.uk/public/ViewDataSet.aspx?ds=5359&lh=42&yn=2001& 3&sn=Neighbourhood%20Renewal&yearfilter=	<u>xSK=-</u>
Pension Credit Claimants	2005-2020
https://www.ninis2.nisra.gov.uk/public/ViewDataSet.aspx?ds=10127&lh=42&yn=2005	-2020&sk=-
3&sn=Neighbourhood%20Renewal&yearfilter=	

Appendix 1

	Personal Independence Payment Recipients https://www.ninis2.nisra.gov.uk/public/ViewDataSet.aspx?ds=10232&lh=42&yn=2018 2020&sk=-3&sn=Neighbourhood%20Renewal&yearfilter=	2018-2020 <u>8-</u>
	Severe Disablement Allowance Recipients https://www.ninis2.nisra.gov.uk/public/ViewDataSet.aspx?ds=5507&lh=42&yn=2011- 3&sn=Neighbourhood%20Renewal&yearfilter=	2011-2014 -2014&sk=-
Theme Education, Skills & Training	Publication Attendance Rates for Post-Primary Pupils by Pupil Residence <u>https://www.ninis2.nisra.gov.uk/public/ViewDataSet.aspx?ds=9701&lh=42&yn=2012- 3&sn=Neighbourhood%20Renewal&yearfilter=</u>	Year(s) 2012-2017 -2017&sk=-
	Attendance Rates for Primary Pupils by Pupil Residence https://www.ninis2.nisra.gov.uk/public/ViewDataSet.aspx?ds=9703&lh=42&yn=2012- 3&sn=Neighbourhood%20Renewal&yearfilter=	2012-2017 -2017&sk=-
	Attendance Rates for Special School Pupils by Residence https://www.ninis2.nisra.gov.uk/Download/Neighbourhood%20Renewal/Attendance ool%20Pupils%20by%20Pupil%20Residence%20(NRA).ods	2012-2017 %20Rates%20for%20Special%20Sch
	Average Primary School Class Size https://www.ninis2.nisra.gov.uk/public/ViewDataSet.aspx?ds=10077&lh=42&yn=2006 3&sn=Neighbourhood%20Renewal&yearfilter=	2006-2019 5-2019&sk=-
	Key Stage 2 Assessment Results https://www.ninis2.nisra.gov.uk/public/Theme.aspx?themeNumber=130&themeNam 20Skills	2012 ue=Children%20Education%20and%

Newcomers

2007-2019

https://www.ninis2.nisra.gov.uk/public/ViewDataSet.aspx?ds=10079&lh=42&yn=2007-2019&sk=-3&sn=Neighbourhood%20Renewal&yearfilter=

Nursery Classes

2004-2019

https://www.ninis2.nisra.gov.uk/public/ViewDataSet.aspx?ds=10081&lh=42&yn=2004-2019&sk=-3&sn=Neighbourhood%20Renewal&yearfilter=

Nursery Schools

2004-2019

https://www.ninis2.nisra.gov.uk/public/ViewDataSet.aspx?ds=10083&lh=42&yn=2004-2019&sk=-3&sn=Neighbourhood%20Renewal&yearfilter=

Post Primary Pupils

2007-2019

https://www.ninis2.nisra.gov.uk/public/ViewDataSet.aspx?ds=10226&lh=42&yn=2007-2019&sk=-3&sn=Neighbourhood%20Renewal&yearfilter=

Pre Schools

2004-2019

https://www.ninis2.nisra.gov.uk/public/ViewDataSet.aspx?ds=10087&lh=42&yn=2004-2019&sk=-3&sn=Neighbourhood%20Renewal&yearfilter=

Primary Pupils

2006-2019

https://www.ninis2.nisra.gov.uk/public/ViewDataSet.aspx?ds=10227&lh=42&yn=2006-2019&sk=-3&sn=Neighbourhood%20Renewal&yearfilter=

Primary Pupils Year 1 - 7 Only

2011-2019

https://www.ninis2.nisra.gov.uk/public/ViewDataSet.aspx?ds=10228&lh=42&yn=2011-2019&sk=-3&sn=Neighbourhood%20Renewal&yearfilter=

Pupil Suspensions

2015-2017

2001

2011

https://www.ninis2.nisra.gov.uk/public/ViewDataSet.aspx?ds=9697&lh=42&yn=2015-2017&sk=-3&sn=Neighbourhood%20Renewal&yearfilter=

Qualifications and Students

https://www.ninis2.nisra.gov.uk/public/ViewDataSet.aspx?ds=5360&lh=42&yn=2001&sk=-3&sn=Neighbourhood%20Renewal&yearfilter=

Qualifications and Students

https://www.ninis2.nisra.gov.uk/public/ViewDataSet.aspx?ds=4052&lh=42&yn=2011&sk=-3&sn=Neighbourhood%20Renewal&yearfilter=

Reception Classes

2004-2019

https://www.ninis2.nisra.gov.uk/public/ViewDataSet.aspx?ds=10094&lh=42&yn=2004-2019&sk=-3&sn=Neighbourhood%20Renewal&yearfilter=

School Leavers

2008-2019

https://www.ninis2.nisra.gov.uk/Download/Children%20Education%20and%20Skills/School%20Leavers%20(NRA).ods

Schools

2006-2019

https://www.ninis2.nisra.gov.uk/public/ViewDataSet.aspx?ds=10092&lh=42&yn=2006-2019&sk=-3&sn=Neighbourhood%20Renewal&yearfilter=

Special Schools

2007-2019

https://www.ninis2.nisra.gov.uk/public/ViewDataSet.aspx?ds=10090&lh=42&yn=2007-2019&sk=-3&sn=Neighbourhood%20Renewal&yearfilter=

Theme Health	PublicationYear(s)Alcohol Related Deaths2007-2019https://www.ninis2.nisra.gov.uk/public/ViewDataSet.aspx?ds=10388&lh=42&yn=2007-2019&sk=-3&sn=Neighbourhood%20Renewal&yearfilter=
	Deaths 2005-2019 https://www.ninis2.nisra.gov.uk/public/ViewDataSet.aspx?ds=10397&lh=42&yn=2005-2019&sk=- 3&sn=Neighbourhood%20Renewal&yearfilter=
	Deaths by Cause2005-2018https://www.ninis2.nisra.gov.uk/public/ViewDataSet.aspx?ds=10031&lh=42&yn=2005-2018&sk=-3&sn=Neighbourhood%20Renewal&yearfilter=
	Deaths from Suicide and Undetermined Intent2001-2018https://www.ninis2.nisra.gov.uk/public/ViewDataSet.aspx?ds=10038&lh=42&yn=2001-2018&sk=-3&sn=Neighbourhood%20Renewal&yearfilter=
	Dental Registrations2013-2018https://www.ninis2.nisra.gov.uk/public/ViewDataSet.aspx?ds=9287&lh=42&yn=2013-2018&sk=-3&sn=Neighbourhood%20Renewal&yearfilter=
	Dental Statistics2013-2017https://www.ninis2.nisra.gov.uk/public/ViewDataSet.aspx?ds=9274&lh=42&yn=2013-2017&sk=-3&sn=Neighbourhood%20Renewal&yearfilter=
	Dentists and Surgeries 2014-2018

https://www.ninis2.nisra.gov.uk/public/ViewDataSet.aspx?ds=9277&lh=42&yn=2014-2018&sk=-3&sn=Neighbourhood%20Renewal&yearfilter=

Drug Related Deaths

2004-2019

https://www.ninis2.nisra.gov.uk/public/ViewDataSet.aspx?ds=10405&lh=42&yn=2004-2019&sk=-3&sn=Neighbourhood%20Renewal&yearfilter=

Health Card Deregistrations to Outside the UK 2013-2020 https://www.ninis2.nisra.gov.uk/public/ViewDataSet.aspx?ds=10271&lh=42&yn=2013-2020&sk=-

3&sn=Neighbourhood%20Renewal&yearfilter=

Health Card Deregistrations from Non-UK Nationals by Country of Birth 2013-2019 https://www.ninis2.nisra.gov.uk/Download/Neighbourhood%20Renewal/Health%20Card%20Registrations%20from%20N on-UK%20Nationals%20By%20Country%20Of%20Birth%20(NRA).ods

Health Card Registrations from Outside the UK

2013-2020 https://www.ninis2.nisra.gov.uk/public/ViewDataSet.aspx?ds=10270&lh=42&yn=2013-2020&sk=-

3&sn=Neighbourhood%20Renewal&yearfilter=

Health Card Registrations from Outside UK by Reason 2013-2019 https://www.ninis2.nisra.gov.uk/public/ViewDataSet.aspx?ds=9903&lh=42&yn=2013-2019&sk=-3&sn=Neighbourhood%20Renewal&yearfilter=

Life Expectancy at Birth

2005-2018

https://www.ninis2.nisra.gov.uk/public/ViewDataSet.aspx?ds=9963&lh=46&yn=2005-2018&sk=-3&sn=Neighbourhood%20Renewal&yearfilter=

Long-Term Health Problem or Disability

2011

Theme Housing

Theme

Work Deprivation

3&sn=Neighbourhood%20Renewal&yearfilter=	
Median Age at Death https://www.ninis2.nisra.gov.uk/public/ViewDataSet.aspx?ds=10365&lh=42&yn=2004 3&sn=Neighbourhood%20Renewal&yearfilter=	2004-2019 -2019&sk=-
Type of Long-Term Condition https://www.ninis2.nisra.gov.uk/public/ViewDataSet.aspx?ds=4055&lh=42&yn=20118 3&sn=Neighbourhood%20Renewal&yearfilter=	2011 Ask=-
Publication Housing Benefit Claimants https://www.ninis2.nisra.gov.uk/public/ViewDataSet.aspx?ds=10157&lh=42&yn=1999 2018&sk=10&sn=People%20and%20Places&yearfilter=	Year(s) 1999, 2001-20 , <u>2001-</u>
Rooms, Amenities, Central Heating and Lowest Floor Level https://www.ninis2.nisra.gov.uk/public/ViewDataSet.aspx?ds=5362&Ih=42&yn=20018 3&sn=Neighbourhood%20Renewal&yearfilter=	2001 <u>ksk=-</u>
https://www.ninis2.nisra.gov.uk/public/ViewDataSet.aspx?ds=5362&lh=42&yn=20018	2011
https://www.ninis2.nisra.gov.uk/public/ViewDataSet.aspx?ds=5362&lh=42&yn=20018 3&sn=Neighbourhood%20Renewal&yearfilter= Tenure and Landlord https://www.ninis2.nisra.gov.uk/public/ViewDataSet.aspx?ds=4054&lh=42&yn=20118	2011 2011 2012 2001

https://www.ninis2.nisra.gov.uk/public/ViewDataSet.aspx?ds=10263&lh=42&yn=2005-2018&sk=-3&sn=Neighbourhood%20Renewal&yearfilter=

Employee Jobs

2001/2003/2005/2007

https://www.ninis2.nisra.gov.uk/public/ViewDataSet.aspx?ds=3912&lh=42&yn=2001,2003,2005,2007&sk=-3&sn=Neighbourhood%20Renewal&yearfilter=

Employment Deprivation NIMDM Measure2010https://www.ninis2.nisra.gov.uk/public/ViewDataSet.aspx?ds=949&lh=42&yn=2010&sk=-3&sn=Neighbourhood%20Renewal&yearfilter=

Jobseekers Allowance Claimants 1999-2020 https://www.ninis2.nisra.gov.uk/public/ViewDataSet.aspx?ds=10260&lh=42&yn=1999-2020&sk=-

3&sn=Neighbourhood%20Renewal&yearfilter=

Quarterly Employment Survey Employee Jobs by Industry Level

2005-2020

https://www.ninis2.nisra.gov.uk/Download/Neighbourhood%20Renewal/Quarterly%20Employment%20Survey%20Survey%20Employment%20Survey%20Surve%20Survey%20Su

Quarterly Employment Survey Employee Jobs by Industry Level, Gender and Working Pa 1993-2020

https://www.ninis2.nisra.gov.uk/Download/Neighbourhood%20Renewal/Quarterly%20Employment%20Survey%20Survey%20Employment%20Survey%20Employment%20Survey%20Employment%20Survey%20Employment%20Survey%20Employment%20Survey%20Employment%20Survey%20Employment%20Survey%20Employment%20Survey%20Employment%20Survey%20Employment%20Survey%20Employment%20Survey%20Employment%20Survey%20Employment%20Survey%20Employment%20Survey%20Employment%20Survey%20Employment%20Survey%20Employment%20Survey%20Employment%20Survey%20Surve%

Steps 2 Success 2014-2019 https://www.ninis2.nisra.gov.uk/public/ViewDataSet.aspx?ds=10189&lh=42&yn=2014-2019&sk= 3&sn=Neighbourhood%20Renewal&yearfilter=

Year Last Worked

2011

https://www.ninis2.nisra.gov.uk/public/ViewDataSet.aspx?ds=3431&lh=42&yn=2011&sk=-3&sn=Neighbourhood%20Renewal&yearfilter=